

## Lower Thames Crossing

### 6.2 Environmental Statement Figures Figure 6.1 - Archaeological Baseline and Assets Assessed as Likely to Experience an Effect (Tracked changes version) (2 of 3)

APFP Regulation 5(2)(a)

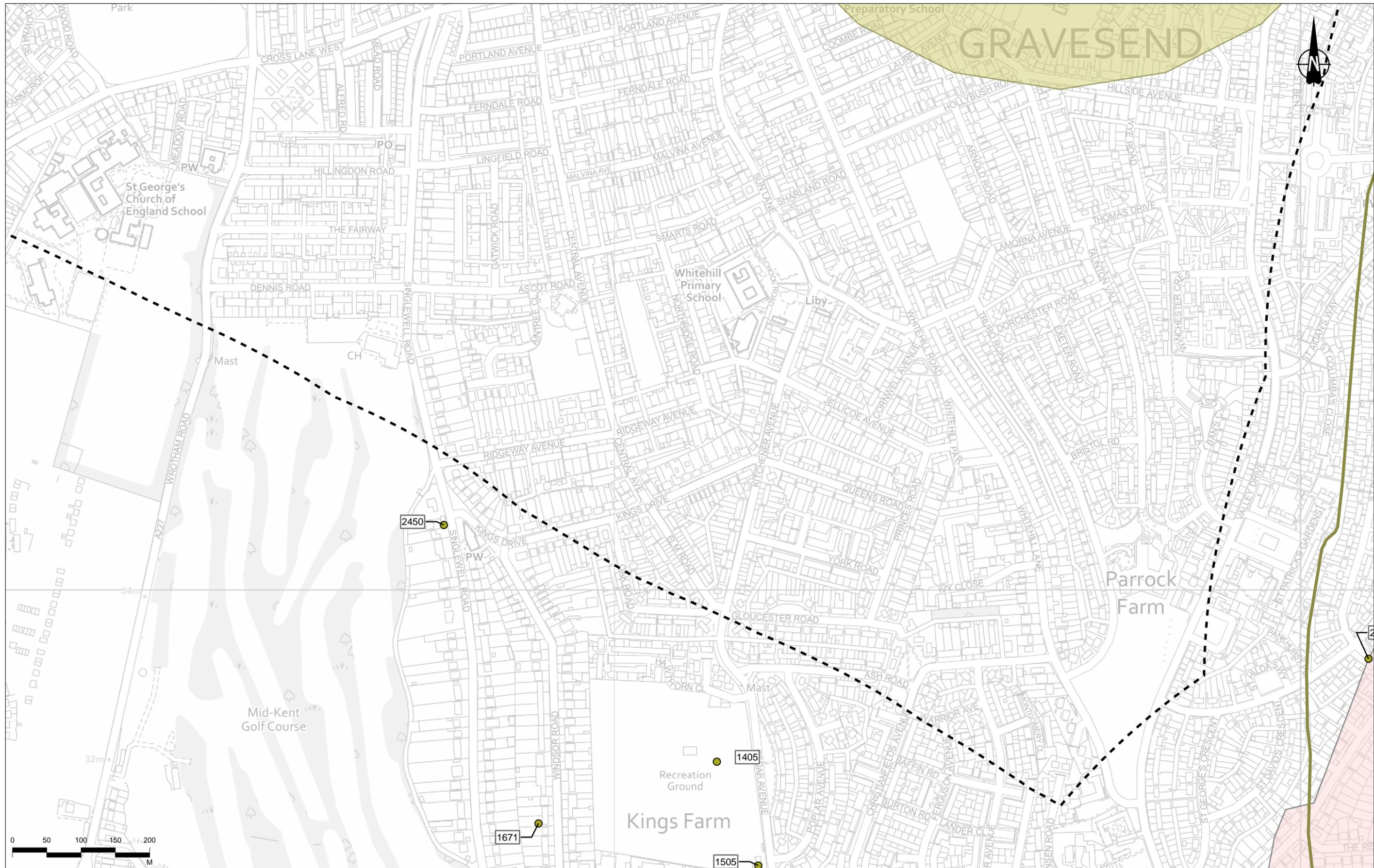
Infrastructure Planning (Applications:  
Prescribed Forms and Procedure)  
Regulations 2009

Volume 6

DATE: December 2023  
DEADLINE: 9

Planning Inspectorate Scheme Ref: TR010032  
Application Document Ref: TR010032/APP/6.2

VERSION: 2.0



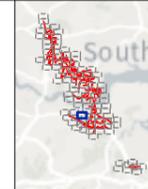
Contains Ordnance Survey data. © Crown copyright and database rights 2022. Ordnance Survey 100030649

|     |        |            |                     |       |      |        |
|-----|--------|------------|---------------------|-------|------|--------|
| P02 | S8     | 26/10/2022 | DCO Application     | MPC   | JG   | BF     |
| P03 | S9     | 28/11/2023 | Deadline 9          | CD    | ED   | BF     |
| Rev | Status | Rev. Date  | Purpose of revision | Drawn | Chkd | Apprvd |

**Legend**  
 1km Cultural Heritage Study Area  
 Landscape Study Area

**Non-designated Archaeological Asset**  
 Asset Not Experiencing Effects

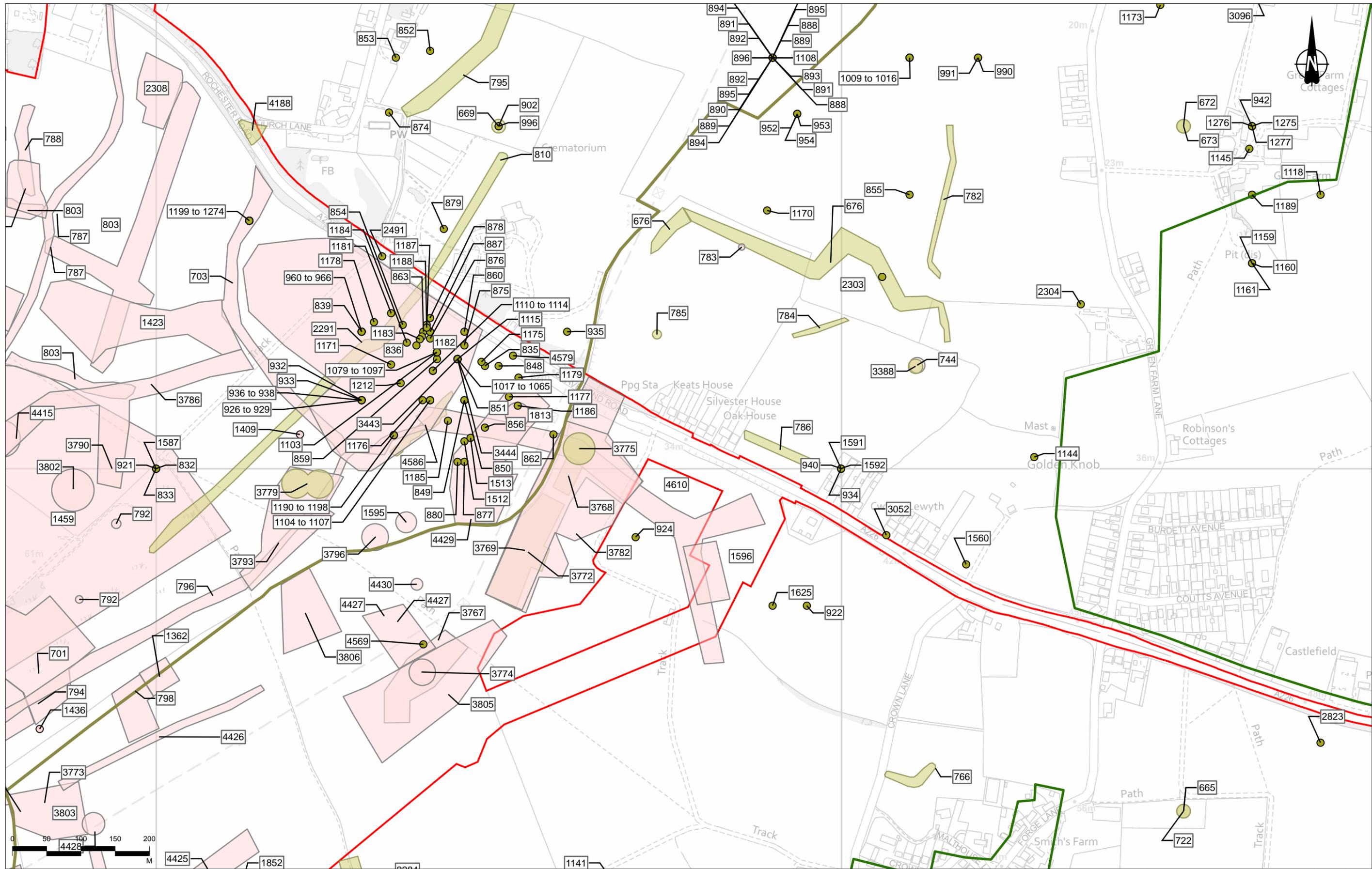
Asset Not Experiencing Effects  
 Asset Not Experiencing Effects  
 Assets Experiencing Effects



Client  
  
 Project  
**LOWER THAMES CROSSING**

|                             |  |               |         |          |     |
|-----------------------------|--|---------------|---------|----------|-----|
| Status                      | PINS SUBMISSION  | Original Size | A3      | Revision | P03 |
| Application Document Number | TR010032/APP/6.2   | Scale         | 1:5,000 |          |     |
| Drawing Title               | Figure 6.1 - Archaeological Baseline and Assets Assessed as Likely to Experience an Effect |               |         |          |     |
| Drawing Number              | HE540039-CJV-EHR-SZP_EGNE0000000-DR-LE-50141   |               |         |          |     |
| Page 31 of 103              |  |               |         |          |     |





Contains Ordnance Survey data. © Crown copyright and database rights 2022. Ordnance Survey 100030649

|     |        |            |                     |       |      |         |
|-----|--------|------------|---------------------|-------|------|---------|
| P02 | S8     | 26/10/2022 | DCO Application     | MPC   | JG   | BF      |
| P03 | S9     | 28/11/2023 | Deadline 9          | CD    | ED   | BF      |
| Rev | Status | Rev. Date  | Purpose of revision | Drawn | Chkd | Apprv'd |

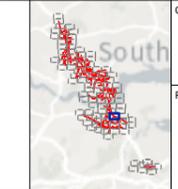
**Legend**

- Order Limits
- 1km Cultural Heritage Study Area
- Landscape Study Area

**Non-designated Archaeological Asset**

- Asset Not Experiencing Effects
- Assets Experiencing Effects

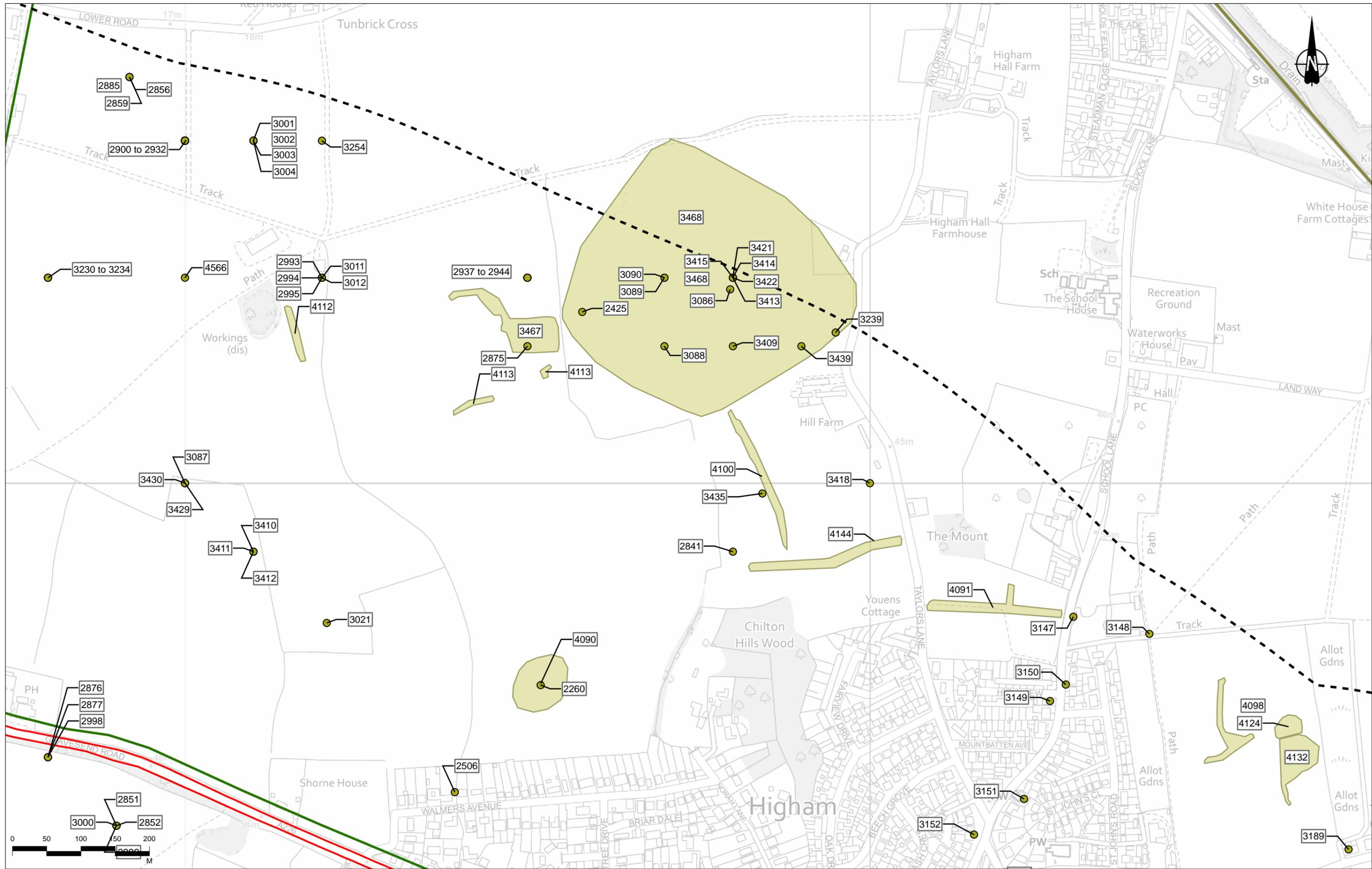
- Asset Not Experiencing Effects
- Assets Experiencing Effects



Client: national highways

Project: LOWER THAMES CROSSING

|                             |  |               |         |          |     |
|-----------------------------|--|---------------|---------|----------|-----|
| Status                      | PINS SUBMISSION  | Original Size | A3      | Revision | P03 |
| Application Document Number | TR010032/APP/6.2   | Scale         | 1:5,000 |          |     |
| Drawing Title               | Figure 6.1 - Archaeological Baseline and Assets Assessed as Likely to Experience an Effect |               |         |          |     |
|                             | Page 33 of 103   |               |         |          |     |
| Drawing Number              | HE540039-CJV-EHR-SZP_EGNE0000000-DR-LE-50141   |               |         |          |     |



Contains Ordnance Survey data. © Crown copyright and database rights 2022. Ordnance Survey 100030649

|     |        |            |                     |       |         |          |
|-----|--------|------------|---------------------|-------|---------|----------|
| P02 | S8     | 26/10/2022 | DCO Application     | MPC   | JG      | BF       |
| P03 | S9     | 28/11/2023 | Deadline 9          | CD    | ED      | BF       |
| Rev | Status | Rev. Date  | Purpose of revision | Drawn | Checked | Approved |

**Legend**

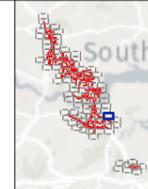
- Order Limits
- 1km Cultural Heritage Study Area
- Landscape Study Area

**Non-designated Archaeological Asset**

- Asset Not Experiencing Effects
- Asset Not Experiencing Effects
- Asset Not Experiencing Effects

**Asset Not Experiencing Effects**

- Asset Not Experiencing Effects

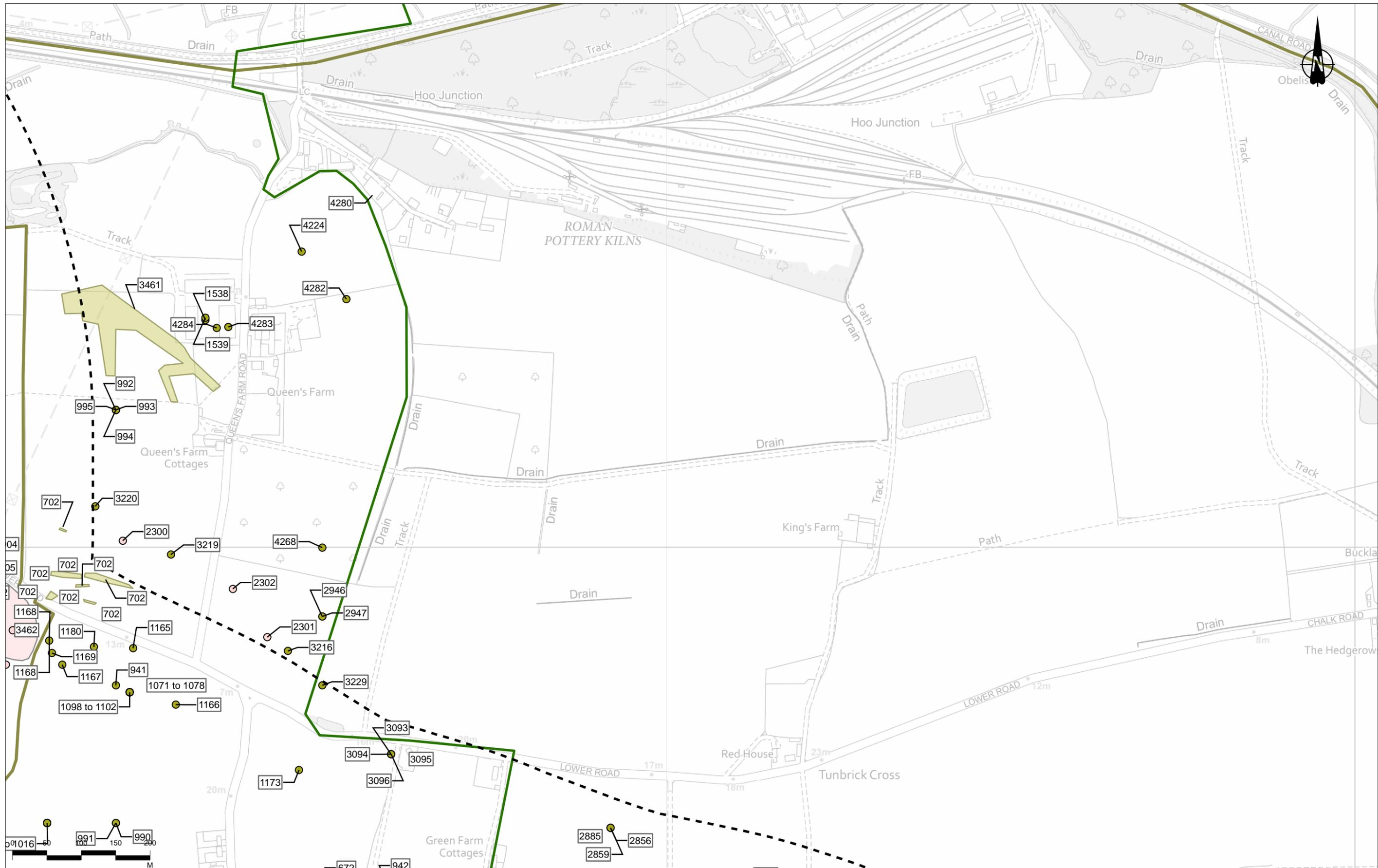


Client: **national highways**

Project: **LOWER THAMES CROSSING**

|                             |  |               |         |          |     |
|-----------------------------|--|---------------|---------|----------|-----|
| Status                      | PINS SUBMISSION  | Original Size | A3      | Revision | P03 |
| Application Document Number | TR010032/APP/6.2   | Scale         | 1:5,000 |          |     |
| Drawing Title               | Figure 6.1 - Archaeological Baseline and Assets Assessed as Likely to Experience an Effect |               |         |          |     |
| Drawing Number              | HE540039-CJV-EHR-SZP_EGNE0000000-DR-LE-50141   |               |         |          |     |

Page 34 of 103



Contains Ordnance Survey data. © Crown copyright and database rights 2022. Ordnance Survey 100030649

|     |        |            |                     |       |      |         |
|-----|--------|------------|---------------------|-------|------|---------|
| P02 | S8     | 26/10/2022 | DCO Application     | MPC   | JG   | BF      |
| P03 | S9     | 28/11/2023 | Deadline 9          | CD    | ED   | BF      |
| Rev | Status | Rev. Date  | Purpose of revision | Drawn | Chkd | Apprv'd |

**Legend**

- 1km Cultural Heritage Study Area (dashed line)
- Landscape Study Area (solid green line)
- Non-designated Archaeological Asset**
  - Asset Not Experiencing Effects (yellow circle)
  - Assets Experiencing Effects (pink circle)
- Asset Not Experiencing Effects (green line)
- Assets Experiencing Effects (pink line)

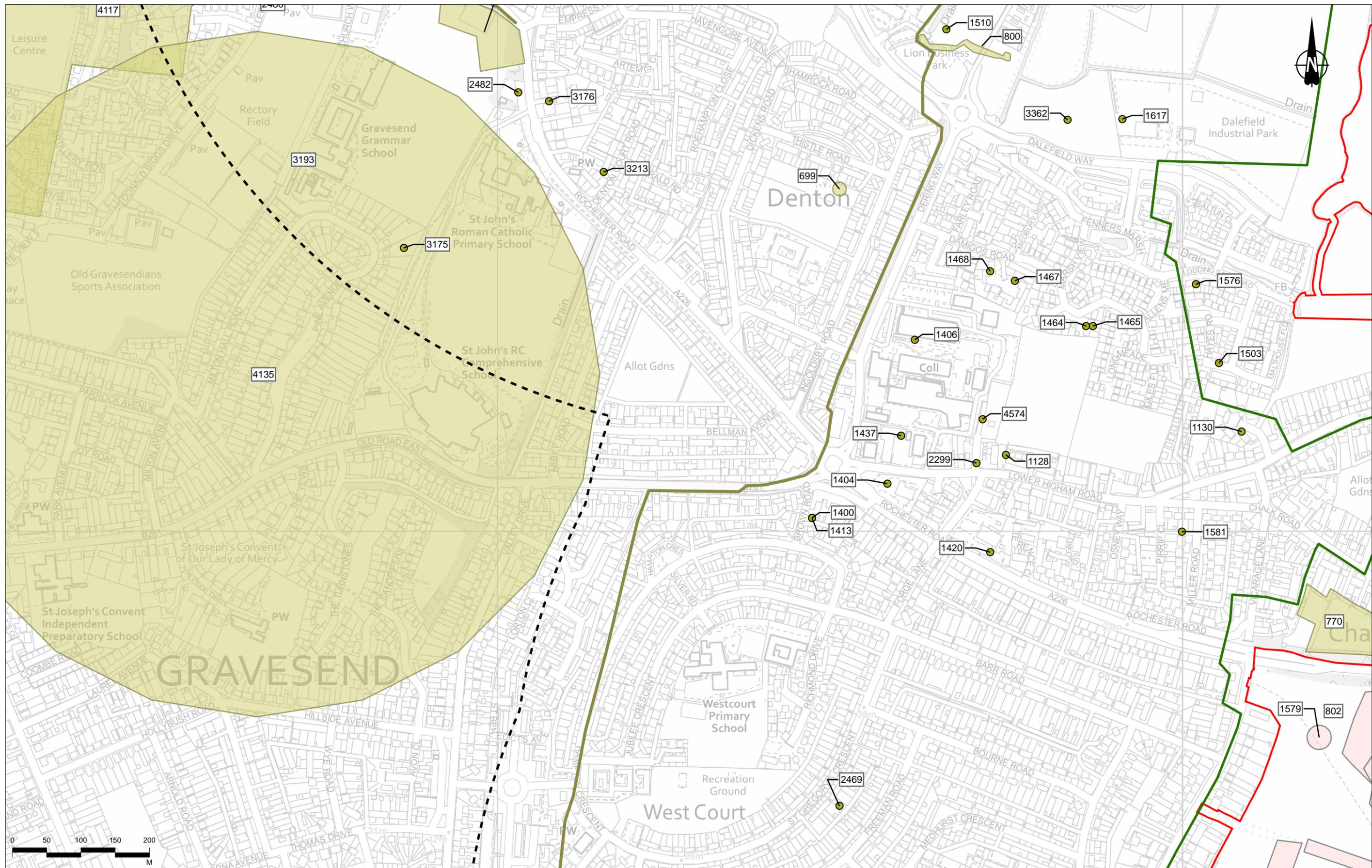


Client: **national highways**

Project: **LOWER THAMES CROSSING**

|                             |  |               |         |          |     |
|-----------------------------|--|---------------|---------|----------|-----|
| Status                      | PINS SUBMISSION  | Original Size | A3      | Revision | P03 |
| Application Document Number | TR010032/APP/6.2   | Scale         | 1:5,000 |          |     |
| Drawing Title               | Figure 6.1 - Archaeological Baseline and Assets Assessed as Likely to Experience an Effect |               |         |          |     |
|                             | Page 35 of 103   |               |         |          |     |
| Drawing Number              | HE540039-CJV-EHR-SZP_EGNE0000000-DR-LE-50141   |               |         |          |     |



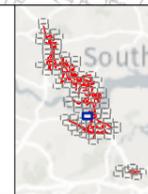


Contains Ordnance Survey data. © Crown copyright and database rights 2022. Ordnance Survey 100030649

|     |        |            |                     |       |      |         |
|-----|--------|------------|---------------------|-------|------|---------|
| P02 | S8     | 26/10/2022 | DCO Application     | MPC   | JG   | BF      |
| P03 | S9     | 28/11/2023 | Deadline 9          | CD    | ED   | BF      |
| Rev | Status | Rev. Date  | Purpose of revision | Drawn | Chkd | Apprv'd |

|                                  |                                     |                                |
|----------------------------------|-------------------------------------|--------------------------------|
| Order Limits                     | Non-designated Archaeological Asset | Asset Not Experiencing Effects |
| 1km Cultural Heritage Study Area | Assets Experiencing Effects         | Asset Not Experiencing Effects |
| Landscape Study Area             | Asset Not Experiencing Effects      | Asset Not Experiencing Effects |

|                                |                             |
|--------------------------------|-----------------------------|
| Asset Not Experiencing Effects | Assets Experiencing Effects |
|--------------------------------|-----------------------------|

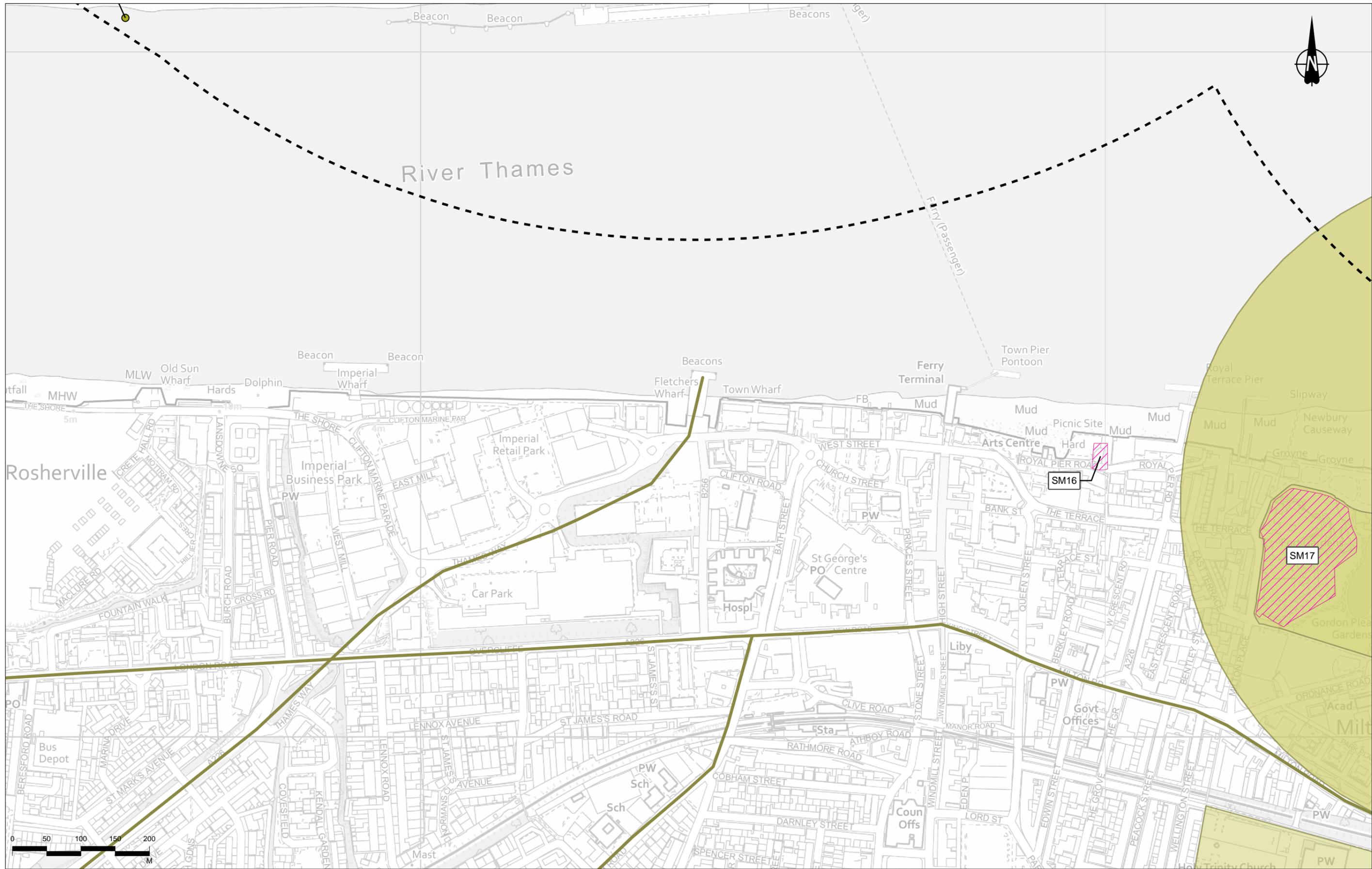


Client: national highways

Project: LOWER THAMES CROSSING

|                             |  |               |         |          |     |
|-----------------------------|--|---------------|---------|----------|-----|
| Status                      | PINS SUBMISSION  | Original Size | A3      | Revision | P03 |
| Application Document Number | TR010032/APP/6.2   | Scale         | 1:5,000 |          |     |
| Drawing Title               | Figure 6.1 - Archaeological Baseline and Assets Assessed as Likely to Experience an Effect |               |         |          |     |
|                             | Page 37 of 103   |               |         |          |     |
| Drawing Number              | HE540039-CJV-EHR-SZP_EGNE0000000-DR-LE-50141   |               |         |          |     |

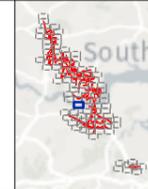




Contains Ordnance Survey data. © Crown copyright and database rights 2022. Ordnance Survey 100030649

| Rev | Status | Rev. Date  | Purpose of revision | Drawn | Chkd | Apprvd |
|-----|--------|------------|---------------------|-------|------|--------|
| P02 | S8     | 26/10/2022 | DCO Application     | MPC   | JG   | BF     |
| P03 | S9     | 28/11/2023 | Deadline 9          | CD    | ED   | BF     |

| Legend |                                     |
|--------|-------------------------------------|
|        | 1km Cultural Heritage Study Area    |
|        | Landscape Study Area                |
|        | Designated Archaeological Asset     |
|        | Non-designated Archaeological Asset |
|        | Asset Not Experiencing Effects      |
|        | Asset Not Experiencing Effects      |
|        | Asset Not Experiencing Effects      |

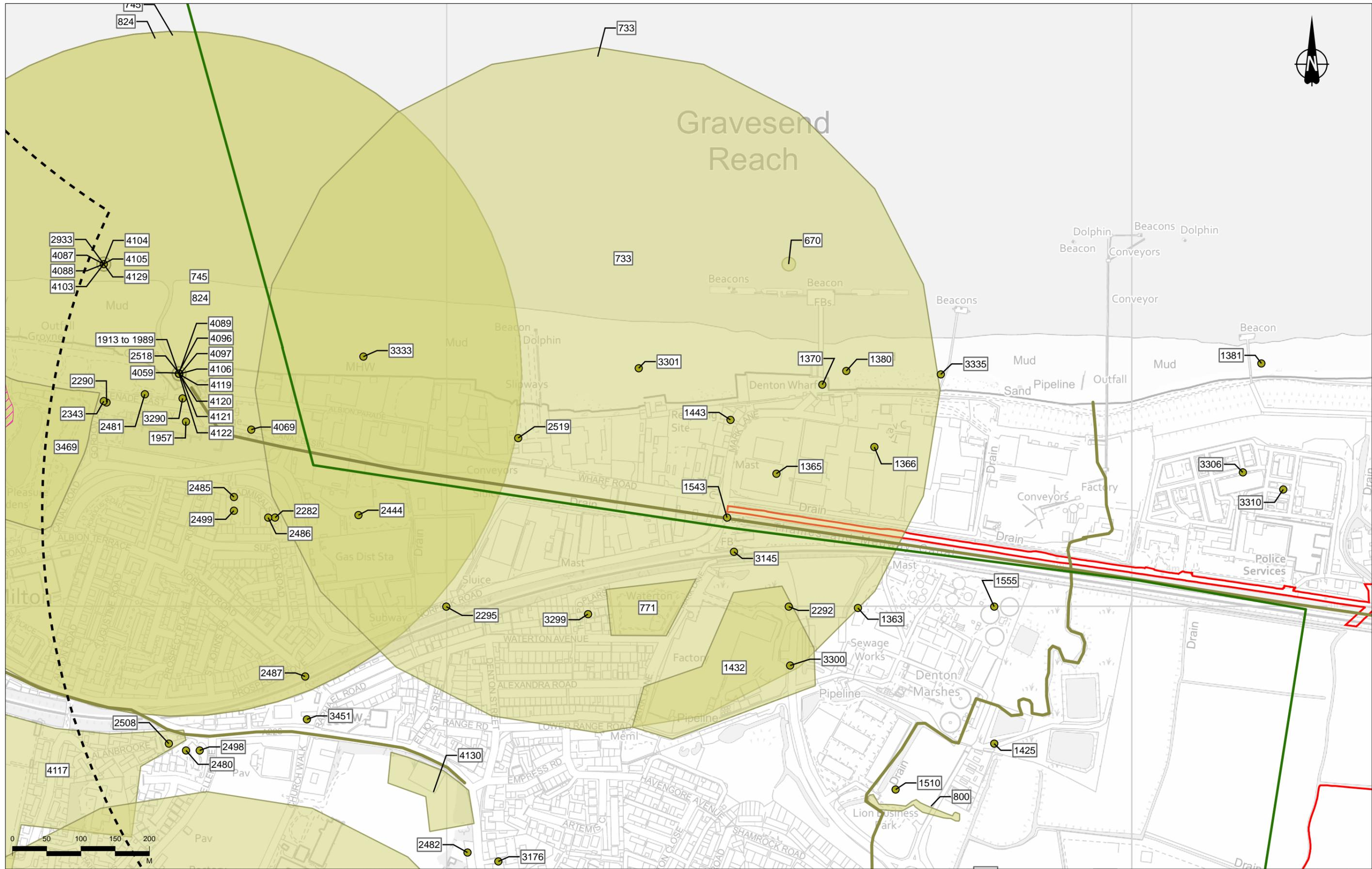


Client: national highways

Project: LOWER THAMES CROSSING

|                             |  |               |         |          |     |
|-----------------------------|--|---------------|---------|----------|-----|
| Status                      | PINS SUBMISSION  | Original Size | A3      | Revision | P03 |
| Application Document Number | TR010032/APP/6.2   | Scale         | 1:5,000 |          |     |
| Drawing Title               | Figure 6.1 - Archaeological Baseline and Assets Assessed as Likely to Experience an Effect |               |         |          |     |
| Drawing Number              | HE540039-CJV-EHR-SZP_EGNE0000000-DR-LE-50141   |               |         |          |     |

Page 38 of 103



Contains Ordnance Survey data. © Crown copyright and database rights 2022. Ordnance Survey 100030649

|     |        |            |                     |       |      |        |
|-----|--------|------------|---------------------|-------|------|--------|
| P02 | S8     | 26/10/2022 | DCO Application     | MPC   | JG   | BF     |
| P03 | S9     | 28/11/2023 | Deadline 9          | CD    | ED   | BF     |
| Rev | Status | Rev. Date  | Purpose of revision | Drawn | Chkd | Apprvd |

**Legend**

- Order Limits
- 1km Cultural Heritage Study Area
- Landscape Study Area

**Designated Archaeological Asset**

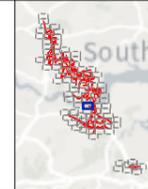
- Scheduled Monument (SM)

**Non-designated Archaeological Asset**

- Asset Not Experiencing Effects

**Asset Not Experiencing Effects**

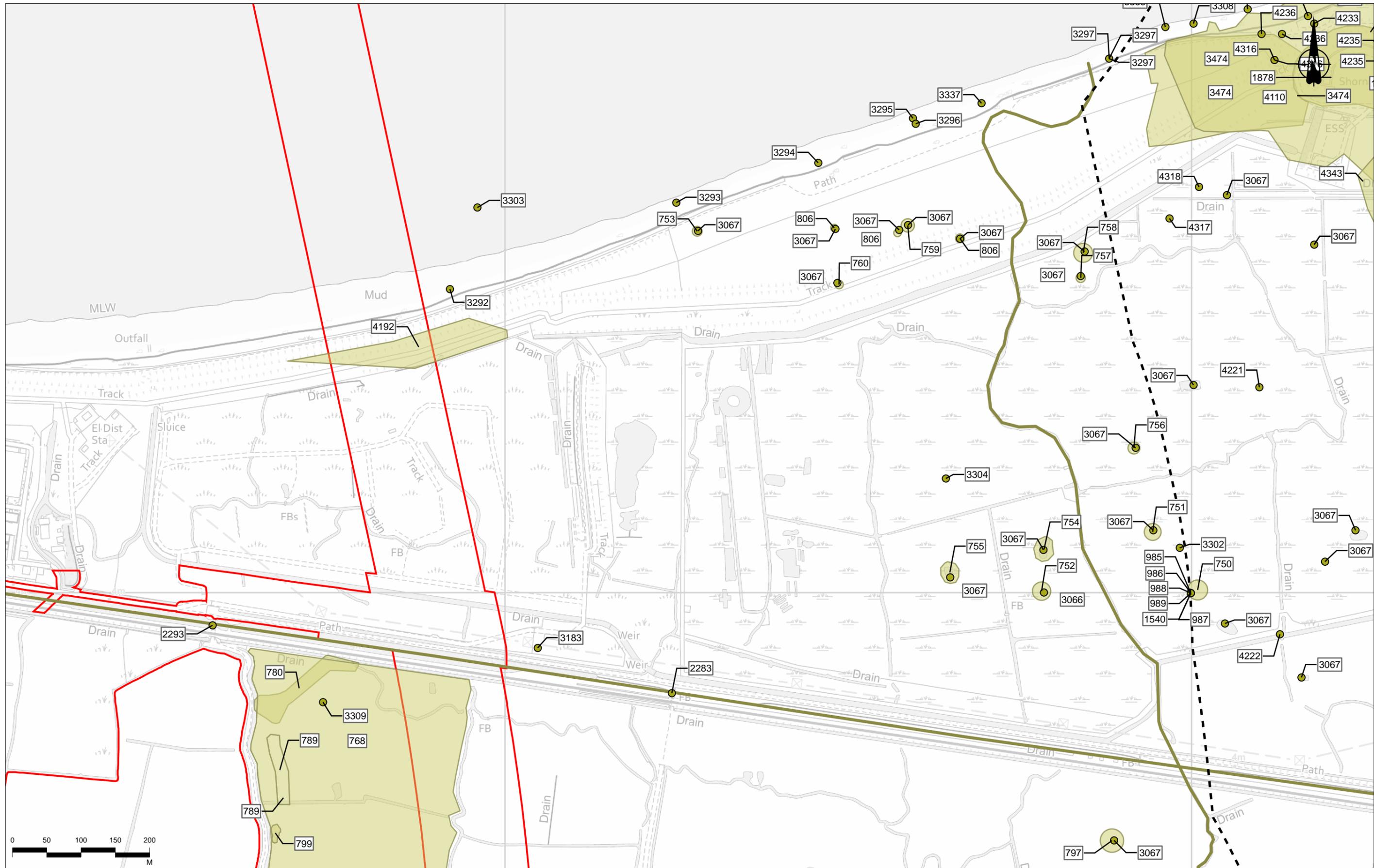
- Asset Not Experiencing Effects
- Asset Not Experiencing Effects



Client: **national highways**

Project: **LOWER THAMES CROSSING**

|                             |  |               |         |          |     |
|-----------------------------|--|---------------|---------|----------|-----|
| Status                      | PINS SUBMISSION  | Original Size | A3      | Revision | P03 |
| Application Document Number | TR010032/APP/6.2   | Scale         | 1:5,000 |          |     |
| Drawing Title               | Figure 6.1 - Archaeological Baseline and Assets Assessed as Likely to Experience an Effect |               |         |          |     |
|                             | Page 39 of 103   |               |         |          |     |
| Drawing Number              | HE540039-CJV-EHR-SZP_EGNE0000000-DR-LE-50141   |               |         |          |     |

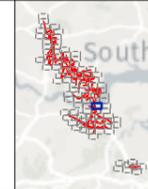


Contains Ordnance Survey data. © Crown copyright and database rights 2022. Ordnance Survey 100030649

|     |        |            |                     |       |      |         |
|-----|--------|------------|---------------------|-------|------|---------|
| P02 | S8     | 26/10/2022 | DCO Application     | MPC   | JG   | BF      |
| P03 | S9     | 28/11/2023 | Deadline 9          | CD    | ED   | BF      |
| Rev | Status | Rev. Date  | Purpose of revision | Drawn | Chkd | Apprv'd |

- Legend**
- Order Limits
  - 1km Cultural Heritage Study Area
  - Landscape Study Area

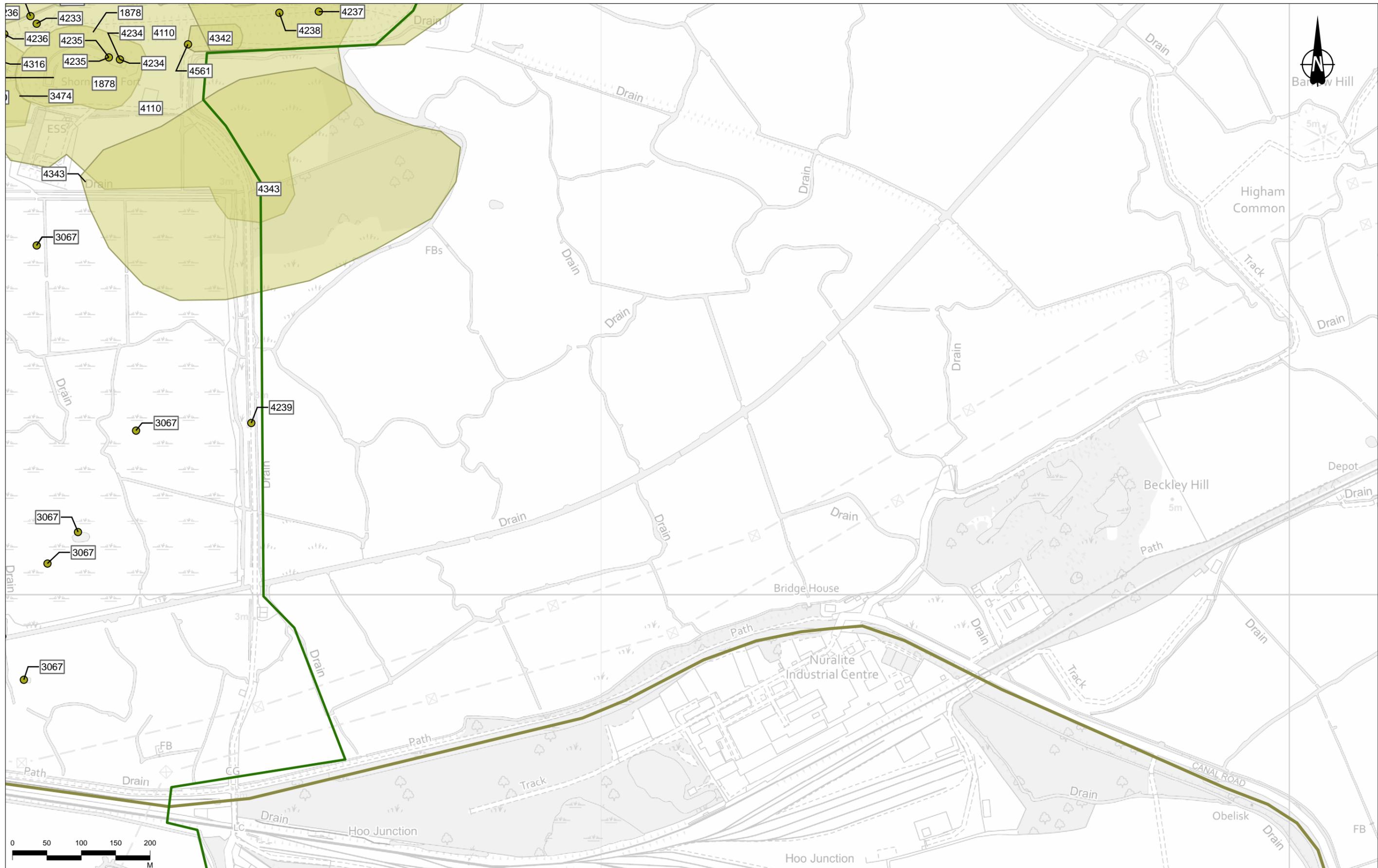
- Non-designated Archaeological Asset**
- Asset Not Experiencing Effects
  - Asset Not Experiencing Effects



Client  
**national highways**

Project  
**LOWER THAMES CROSSING**

|                             |  |               |         |          |     |
|-----------------------------|--|---------------|---------|----------|-----|
| Status                      | PINS SUBMISSION  | Original Size | A3      | Revision | P03 |
| Application Document Number | TR010032/APP/6.2   | Scale         | 1:5,000 |          |     |
| Drawing Title               | Figure 6.1 - Archaeological Baseline and Assets Assessed as Likely to Experience an Effect |               |         |          |     |
|                             | Page 40 of 103   |               |         |          |     |
| Drawing Number              | HE540039-CJV-EHR-SZP_EGNE0000000-DR-LE-50141   |               |         |          |     |

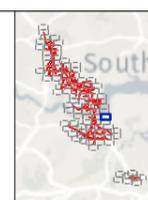


Contains Ordnance Survey data. © Crown copyright and database rights 2022. Ordnance Survey 100030649

| P02 | S8     | 26/10/2022 | DCO Application     | MPC   | JG   | BF      |
|-----|--------|------------|---------------------|-------|------|---------|
| P03 | S9     | 26/11/2023 | Deadline 9          | CD    | ED   | BF      |
| Rev | Status | Rev. Date  | Purpose of revision | Drawn | Chkd | Apprv'd |

**Legend**

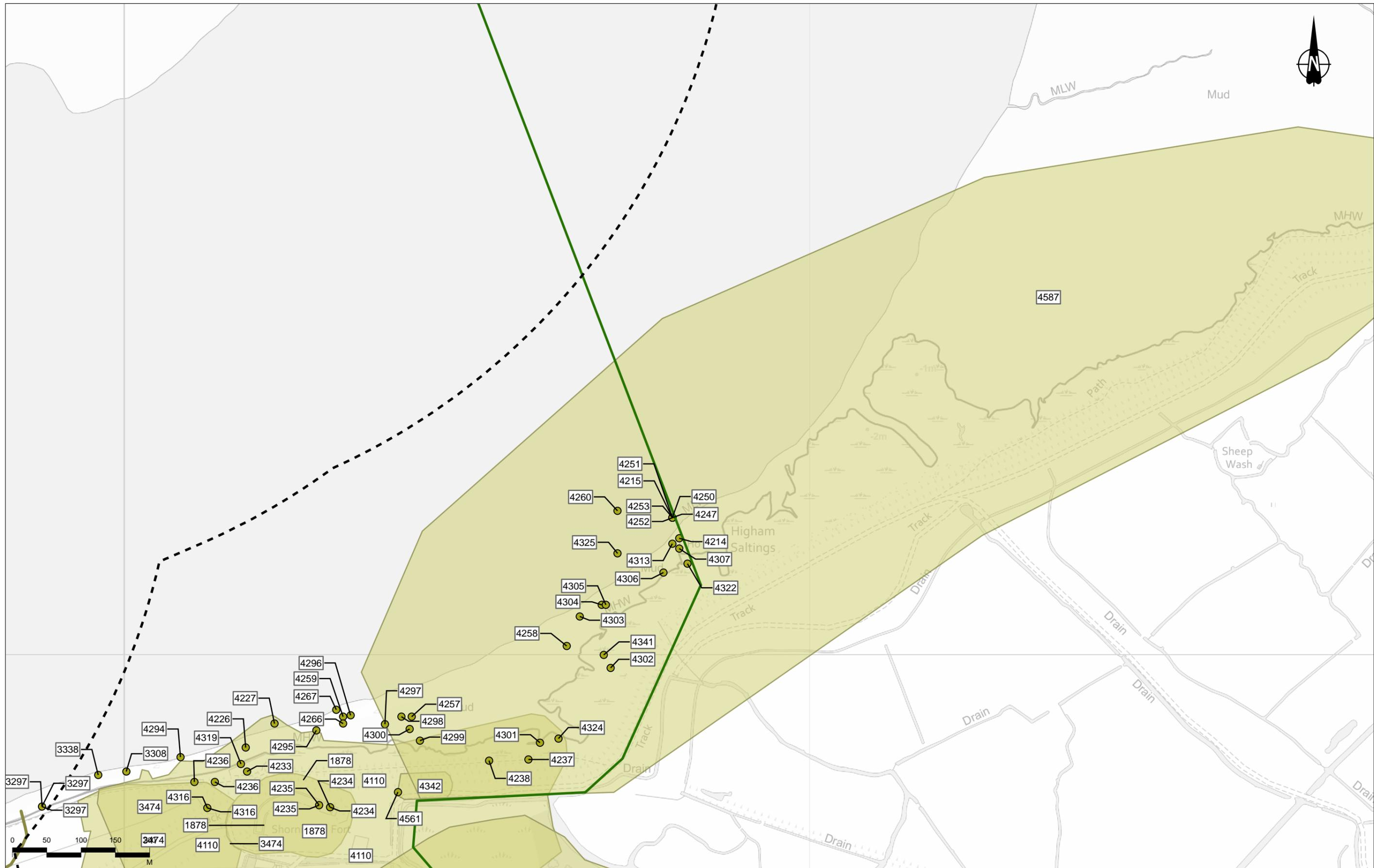
- 1km Cultural Heritage Study Area
- Landscape Study Area
- Non-designated Archaeological Asset
- Asset Not Experiencing Effects
- Asset Not Experiencing Effects
- Asset Not Experiencing Effects



Client  
 national highways

Project  
**LOWER THAMES CROSSING**

|                             |  |               |         |          |     |
|-----------------------------|--|---------------|---------|----------|-----|
| Status                      | PINS SUBMISSION  | Original Size | A3      | Revision | P03 |
| Application Document Number | TR010032/APP/6.2   | Scale         | 1:5,000 |          |     |
| Drawing Title               | Figure 6.1 - Archaeological Baseline and Assets Assessed as Likely to Experience an Effect<br>Page 41 of 103 |               |         |          |     |
| Drawing Number              | HE540039-CJV-EHR-SZP_EGNE00000000-DR-LE-50141  |               |         |          |     |

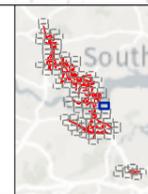


Contains Ordnance Survey data. © Crown copyright and database rights 2022. Ordnance Survey 100030649

| Rev | Status | Rev. Date  | Purpose of revision | Drawn | Chkd | Apprvd |
|-----|--------|------------|---------------------|-------|------|--------|
| P02 | S8     | 26/10/2022 | DCO Application     | MPC   | JG   | BF     |
| P03 | S9     | 28/11/2023 | Deadline 9          | CD    | ED   | BF     |

**Legend**


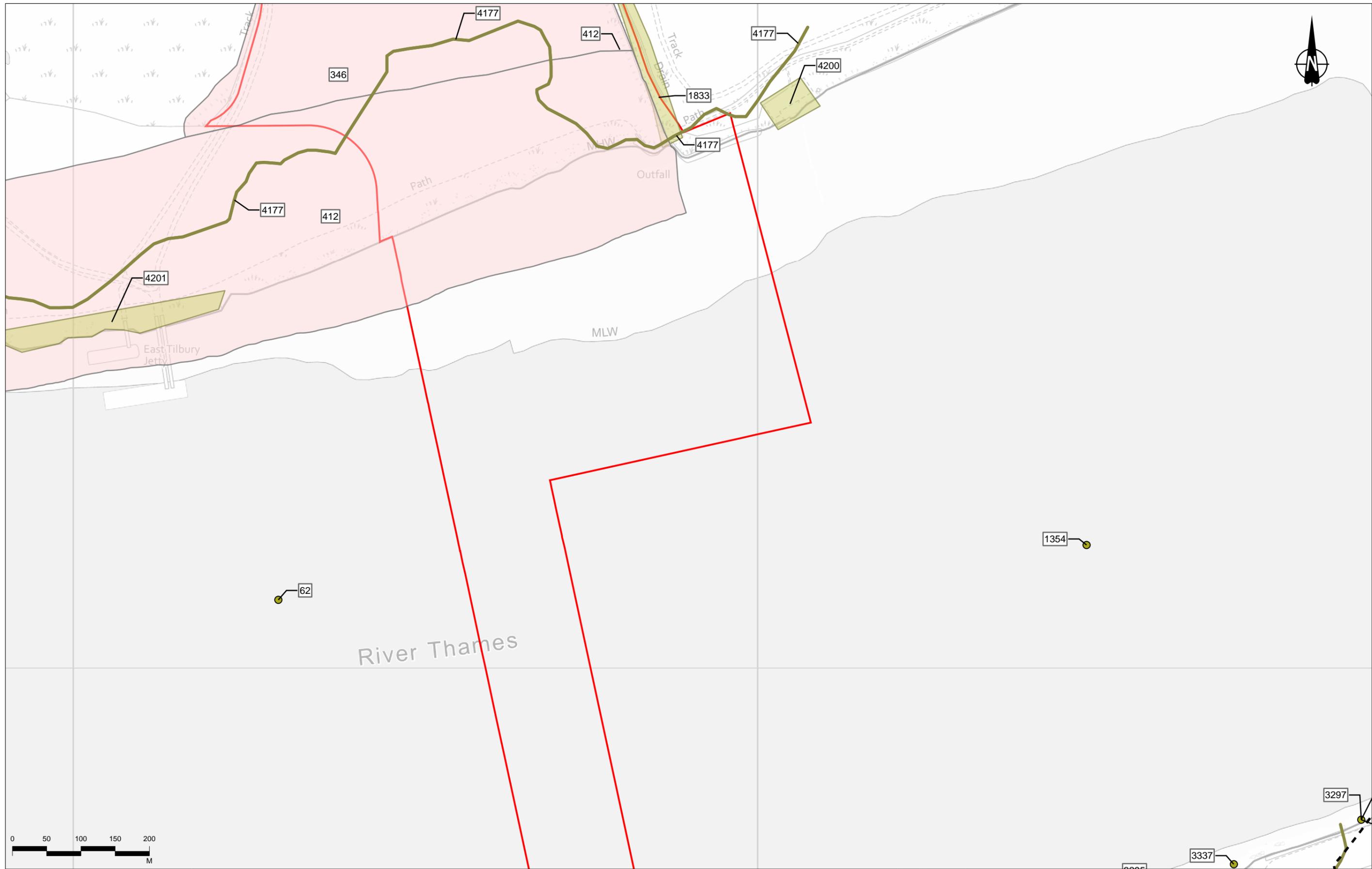
- 1km Cultural Heritage Study Area
- Landscape Study Area
- Non-designated Archaeological Asset
- Asset Not Experiencing Effects
- Asset Not Experiencing Effects
- Asset Not Experiencing Effects



Client: **national highways**

Project: **LOWER THAMES CROSSING**

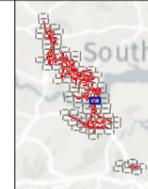
|                             |  |               |         |          |     |
|-----------------------------|--|---------------|---------|----------|-----|
| Status                      | PINS SUBMISSION  | Original Size | A3      | Revision | P03 |
| Application Document Number | TR010032/APP/6.2   | Scale         | 1:5,000 |          |     |
| Drawing Title               | Figure 6.1 - Archaeological Baseline and Assets Assessed as Likely to Experience an Effect |               |         |          |     |
|                             | Page 42 of 103   |               |         |          |     |
| Drawing Number              | HE540039-CJV-EHR-SZP_EGNE0000000-DR-LE-50141   |               |         |          |     |



Contains Ordnance Survey data. © Crown copyright and database rights 2022. Ordnance Survey 100030649

| P02 | S8     | 26/10/2022 | DCO Application     | MPC   | JG   | BF      |
|-----|--------|------------|---------------------|-------|------|---------|
| P03 | S9     | 28/11/2023 | Deadline 9          | CD    | ED   | BF      |
| Rev | Status | Rev. Date  | Purpose of revision | Drawn | Chkd | Apprv'd |

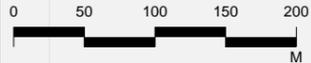
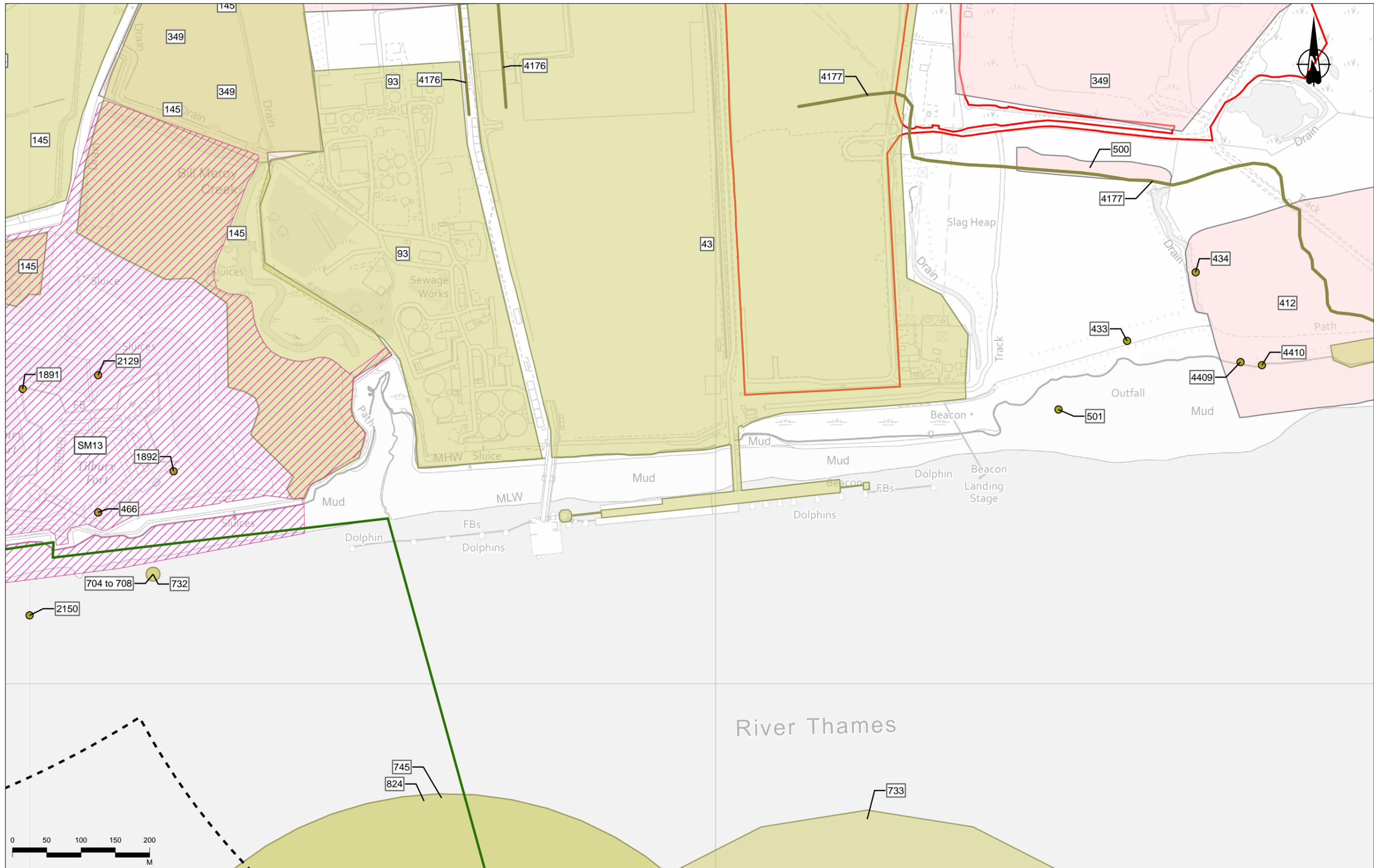
- Legend**
- Order Limits
  - 1km Cultural Heritage Study Area
  - Landscape Study Area
- Non-designated Archaeological Asset**
- Asset Not Experiencing Effects
  - Asset Not Experiencing Effects
- Asset Not Experiencing Effects
  - Assets Experiencing Effects



Client  
**national highways**

Project  
**LOWER THAMES CROSSING**

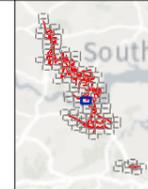
|                             |  |               |         |          |     |
|-----------------------------|--|---------------|---------|----------|-----|
| Status                      | PINS SUBMISSION  | Original Size | A3      | Revision | P03 |
| Application Document Number | TR010032/APP/6.2   | Scale         | 1:5,000 |          |     |
| Drawing Title               | Figure 6.1 - Archaeological Baseline and Assets Assessed as Likely to Experience an Effect |               |         |          |     |
|                             | Page 43 of 103   |               |         |          |     |
| Drawing Number              | HE540039-CJV-EHR-SZP_EGNE00000000-DR-LE-50141  |               |         |          |     |



Contains Ordnance Survey data. © Crown copyright and database rights 2022. Ordnance Survey 100030649

| Rev | Status | Rev. Date  | Purpose of revision | Drawn | Chkd | Apprv'd |
|-----|--------|------------|---------------------|-------|------|---------|
| P02 | S8     | 26/10/2022 | DCO Application     | MPC   | JG   | BF      |
| P03 | S9     | 28/11/2023 | Deadline 9          | CD    | ED   | BF      |

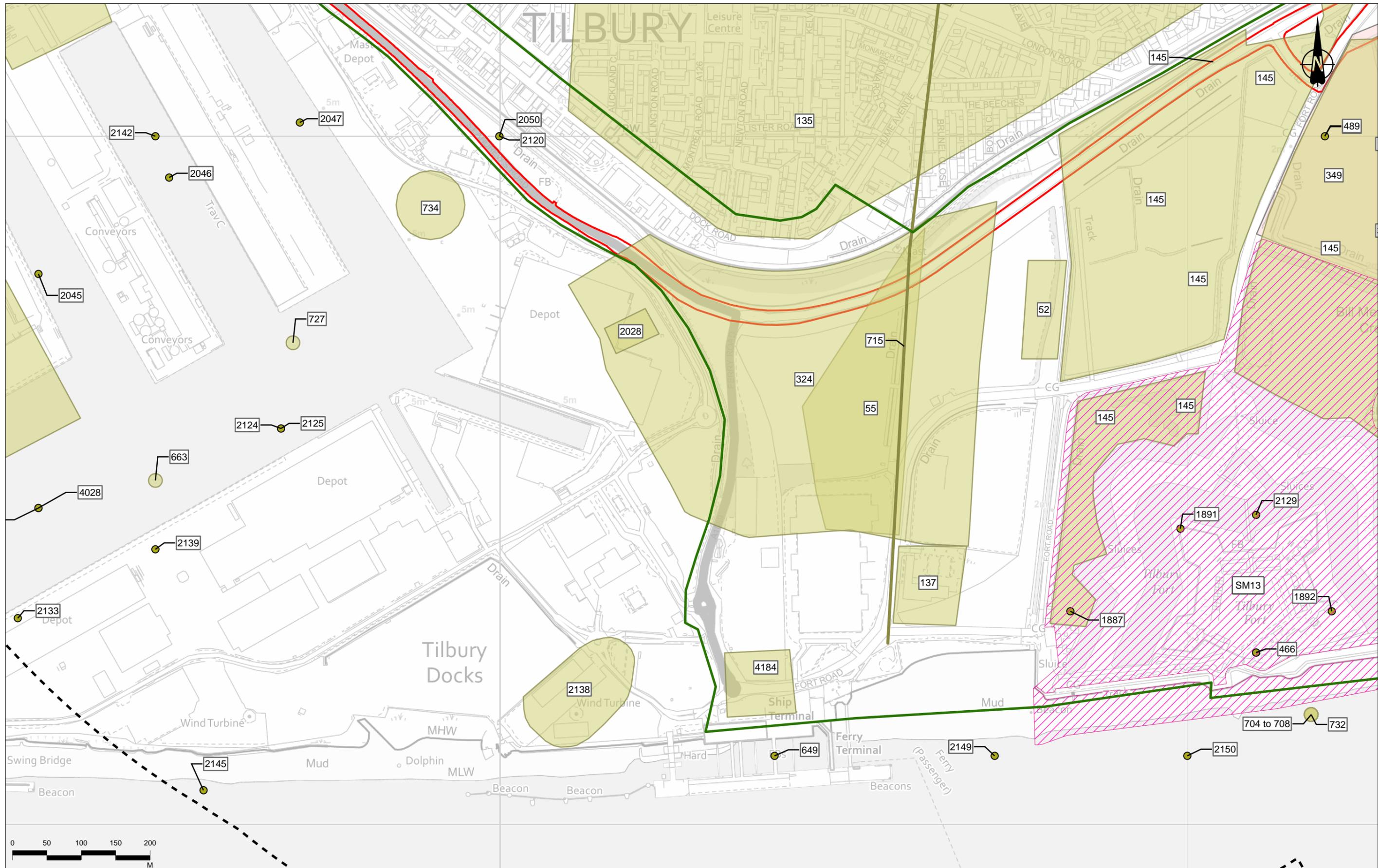
| Legend                                     |                                  |
|--|----------------------------------|
|  | Order Limits                     |
|  | 1km Cultural Heritage Study Area |
|  | Landscape Study Area             |
| <b>Designated Archaeological Asset</b>     |                                  |
|  | Scheduled Monument (SM)          |
| <b>Non-designated Archaeological Asset</b> |                                  |
|  | Asset Not Experiencing Effects   |
|  | Asset Not Experiencing Effects   |
|  | Assets Experiencing Effects      |



Client  
**national highways**

Project  
**LOWER THAMES CROSSING**

|                             |  |               |         |          |     |
|-----------------------------|--|---------------|---------|----------|-----|
| Status                      | PINS SUBMISSION  | Original Size | A3      | Revision | P03 |
| Application Document Number | TR010032/APP/6.2   | Scale         | 1:5,000 |          |     |
| Drawing Title               | Figure 6.1 - Archaeological Baseline and Assets Assessed as Likely to Experience an Effect |               |         |          |     |
|                             | Page 44 of 103   |               |         |          |     |
| Drawing Number              | HE540039-CJV-EHR-SZP_EGNE0000000-DR-LE-50141   |               |         |          |     |

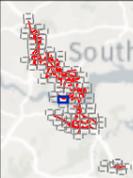


Contains Ordnance Survey data. © Crown copyright and database rights 2022. Ordnance Survey 100030649

|     |        |            |                     |       |      |        |
|-----|--------|------------|---------------------|-------|------|--------|
| P02 | S8     | 26/10/2022 | DCO Application     | MPC   | JG   | BF     |
| P03 | S9     | 28/11/2023 | Deadline 9          | CD    | ED   | BF     |
| Rev | Status | Rev. Date  | Purpose of revision | Drawn | Chkd | Apprvd |

| Legend |                                  | Designated Archaeological Asset |                             | Non-designated Archaeological Asset |                                |
|--------|----------------------------------|---------------------------------|-----------------------------|-------------------------------------|--------------------------------|
|        | Order Limits                     |                                 | Scheduled Monument (SM)     |                                     | Landscape Study Area           |
|        | 1km Cultural Heritage Study Area |                                 | Assets Experiencing Effects |                                     | Asset Not Experiencing Effects |
|        | Landscape Study Area             |                                 | Assets Experiencing Effects |                                     | Asset Not Experiencing Effects |

|  |                                |
|--|--------------------------------|
|  | Asset Not Experiencing Effects |
|  | Asset Not Experiencing Effects |
|  | Assets Experiencing Effects    |
|  | Asset Not Experiencing Effects |



Client

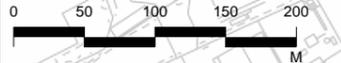
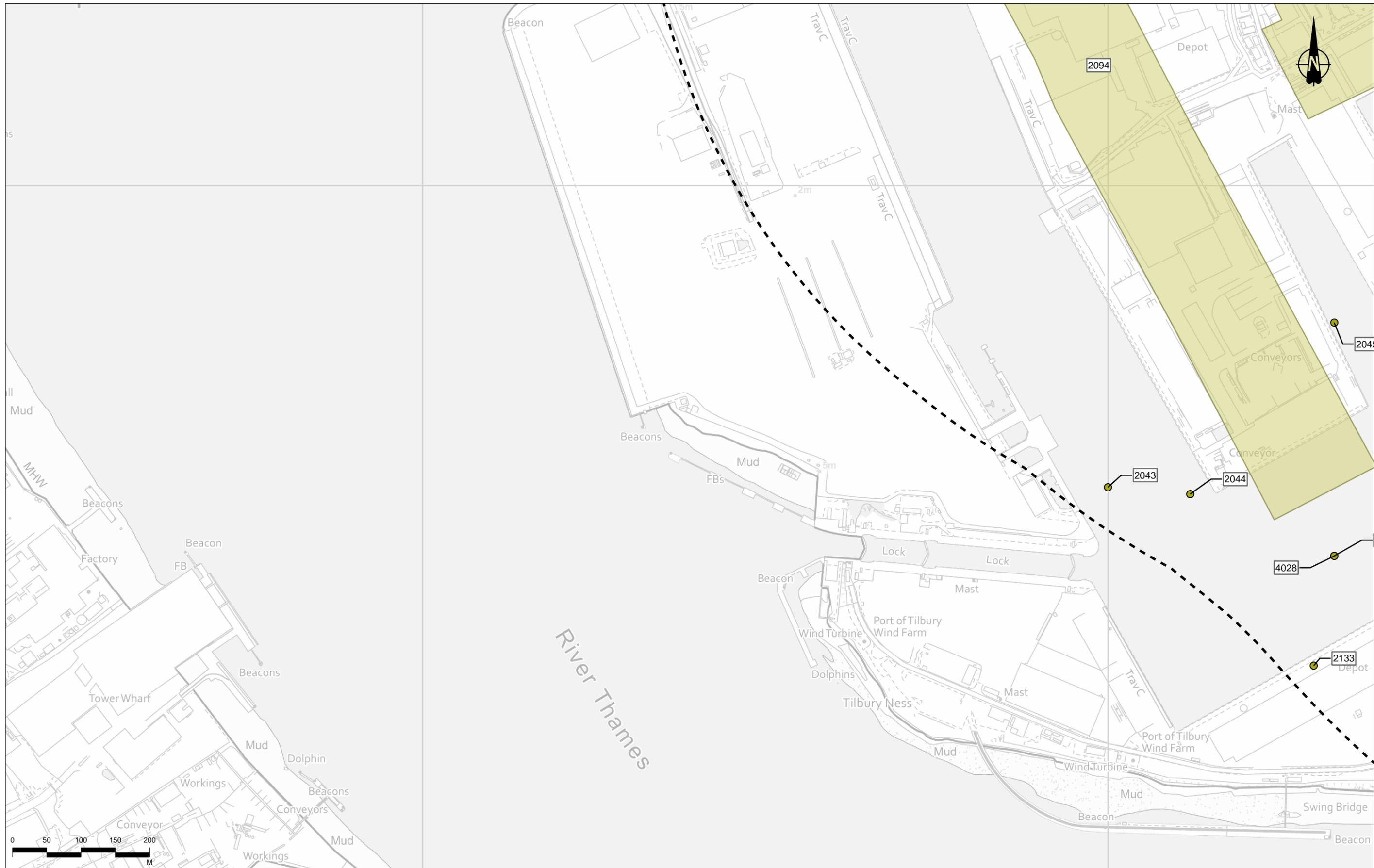


Project

**LOWER THAMES CROSSING**

|                             |  |  |               |         |          |     |
|-----------------------------|--|--|---------------|---------|----------|-----|
| Status                      | PINS SUBMISSION  |  | Original Size | A3      | Revision | P03 |
| Application Document Number | TR010032/APP/6.2   |  | Scale         | 1:5,000 |          |     |
| Drawing Title               | Figure 6.1 - Archaeological Baseline and Assets Assessed as Likely to Experience an Effect |  |               |         |          |     |
|                             | Page 45 of 103   |  |               |         |          |     |
| Drawing Number              | HE540039-CJV-EHR-SZP_EGNE0000000-DR-LE-50141   |  |               |         |          |     |





Contains Ordnance Survey data. © Crown copyright and database rights 2022. Ordnance Survey 100030649

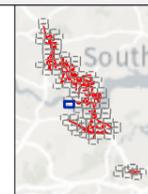
| Rev | Status | Rev. Date  | Purpose of revision | Drawn | Chkd | Apprv'd |
|-----|--------|------------|---------------------|-------|------|---------|
| P02 | S8     | 26/10/2022 | DCO Application     | MPC   | JG   | BF      |
| P03 | S9     | 28/11/2023 | Deadline 9          | CD    | ED   | BF      |

**Legend**

- 1km Cultural Heritage Study Area
- Landscape Study Area

**Non-designated Archaeological Asset**

- Asset Not Experiencing Effects
- Asset Not Experiencing Effects



Client  
**national highways**

Project  
**LOWER THAMES CROSSING**

|                             |  |               |         |          |     |
|-----------------------------|--|---------------|---------|----------|-----|
| Status                      | PINS SUBMISSION  | Original Size | A3      | Revision | P03 |
| Application Document Number | TR010032/APP/6.2   | Scale         | 1:5,000 |          |     |
| Drawing Title               | Figure 6.1 - Archaeological Baseline and Assets Assessed as Likely to Experience an Effect<br>Page 46 of 103 |               |         |          |     |
| Drawing Number              | HE540039-CJV-EHR-SZP_EGNE0000000-DR-LE-50141   |               |         |          |     |



Contains Ordnance Survey data. © Crown copyright and database rights 2022. Ordnance Survey 100030649

| Rev | Status | Rev. Date  | Purpose of revision | Drawn | Chkd | Apprv'd |
|-----|--------|------------|---------------------|-------|------|---------|
| P02 | S8     | 26/10/2022 | DCO Application     | MPC   | JG   | BF      |
| P03 | S9     | 28/11/2023 | Deadline 9          | CD    | ED   | BF      |

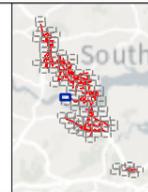
**Legend**

- 1km Cultural Heritage Study Area
- Landscape Study Area

**Non-designated Archaeological Asset**

- Asset Not Experiencing Effects

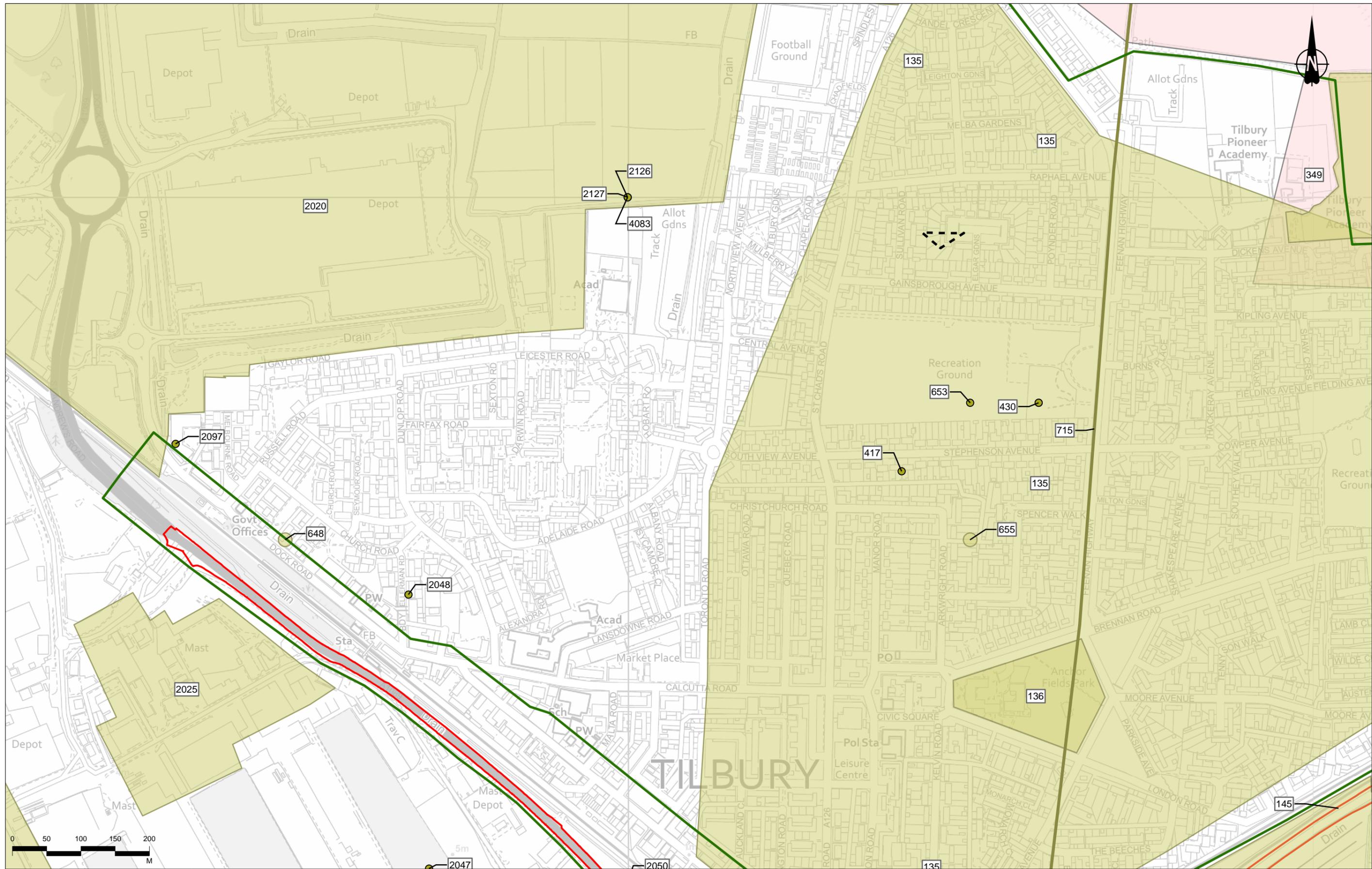
- Asset Not Experiencing Effects
- Asset Not Experiencing Effects



Client: **national highways**

Project: **LOWER THAMES CROSSING**

|                             |  |               |         |          |     |
|-----------------------------|--|---------------|---------|----------|-----|
| Status                      | PINS SUBMISSION  | Original Size | A3      | Revision | P03 |
| Application Document Number | TR010032/APP/6.2   | Scale         | 1:5,000 |          |     |
| Drawing Title               | Figure 6.1 - Archaeological Baseline and Assets Assessed as Likely to Experience an Effect |               |         |          |     |
|                             | Page 47 of 103   |               |         |          |     |
| Drawing Number              | HE540039-CJV-EHR-SZP_EGNE0000000-DR-LE-50141   |               |         |          |     |

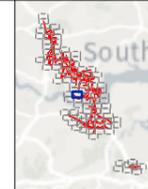


Contains Ordnance Survey data. © Crown copyright and database rights 2022. Ordnance Survey 100030649

|     |        |            |                     |       |      |         |
|-----|--------|------------|---------------------|-------|------|---------|
| P02 | S8     | 26/10/2022 | DCO Application     | MPC   | JG   | BF      |
| P03 | S9     | 28/11/2023 | Deadline 9          | CD    | ED   | BF      |
| Rev | Status | Rev. Date  | Purpose of revision | Drawn | Chkd | Apprv'd |

|  |                                  |                                |
|--|----------------------------------|--------------------------------|
| Order Limits                               | 1km Cultural Heritage Study Area | Landscape Study Area           |
| <b>Non-designated Archaeological Asset</b> |                                  |                                |
| Asset Not Experiencing Effects             | Asset Not Experiencing Effects   | Asset Not Experiencing Effects |

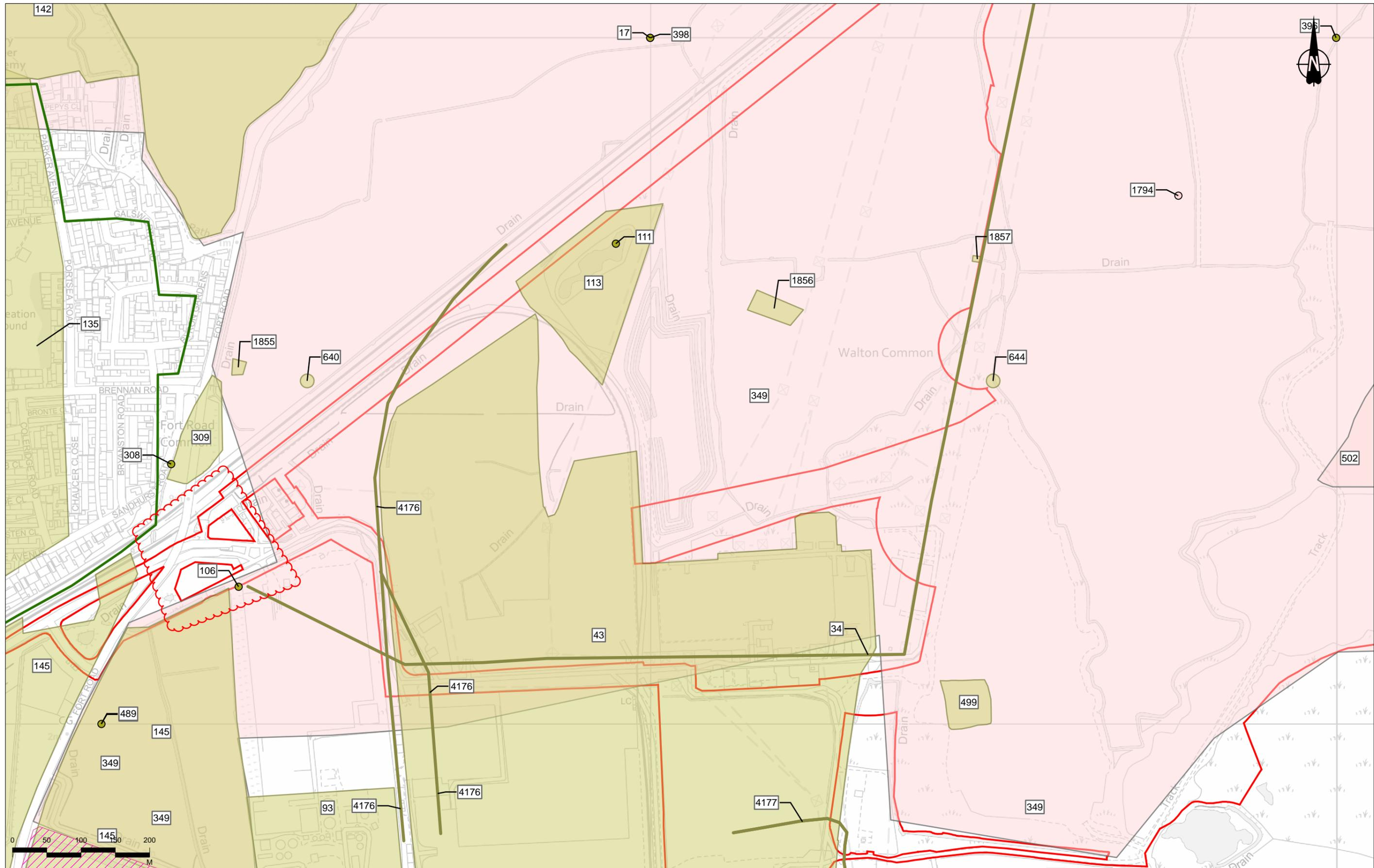
|                                |                             |
|--------------------------------|-----------------------------|
| Asset Not Experiencing Effects | Assets Experiencing Effects |
|--------------------------------|-----------------------------|



Client: national highways

Project: LOWER THAMES CROSSING

|                             |  |               |         |          |     |
|-----------------------------|--|---------------|---------|----------|-----|
| Status                      | PINS SUBMISSION  | Original Size | A3      | Revision | P03 |
| Application Document Number | TR010032/APP/6.2   | Scale         | 1:5,000 |          |     |
| Drawing Title               | Figure 6.1 - Archaeological Baseline and Assets Assessed as Likely to Experience an Effect |               |         |          |     |
| Drawing Number              | HE540039-CJV-EHR-SZP_EGNE0000000-DR-LE-50141   |               |         |          |     |

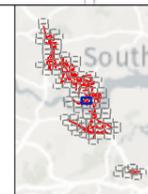


Contains Ordnance Survey data. © Crown copyright and database rights 2022. Ordnance Survey 100030649

|     |        |            |                     |       |      |        |
|-----|--------|------------|---------------------|-------|------|--------|
| P02 | S8     | 26/10/2022 | DCO Application     | MPC   | JG   | BF     |
| P03 | S9     | 28/11/2023 | Deadline 9          | CD    | ED   | BF     |
| Rev | Status | Rev. Date  | Purpose of revision | Drawn | Chkd | Apprvd |

|                                  |  |                                |
|----------------------------------|--|--------------------------------|
| Order Limits                     | <b>Designated Archaeological Asset</b>     | Assets Experiencing Effects    |
| 1km Cultural Heritage Study Area | Scheduled Monument (SM)                    | Asset Not Experiencing Effects |
| Landscape Study Area             | <b>Non-designated Archaeological Asset</b> | Asset Not Experiencing Effects |
|                                  | Asset Not Experiencing Effects             | Assets Experiencing Effects    |

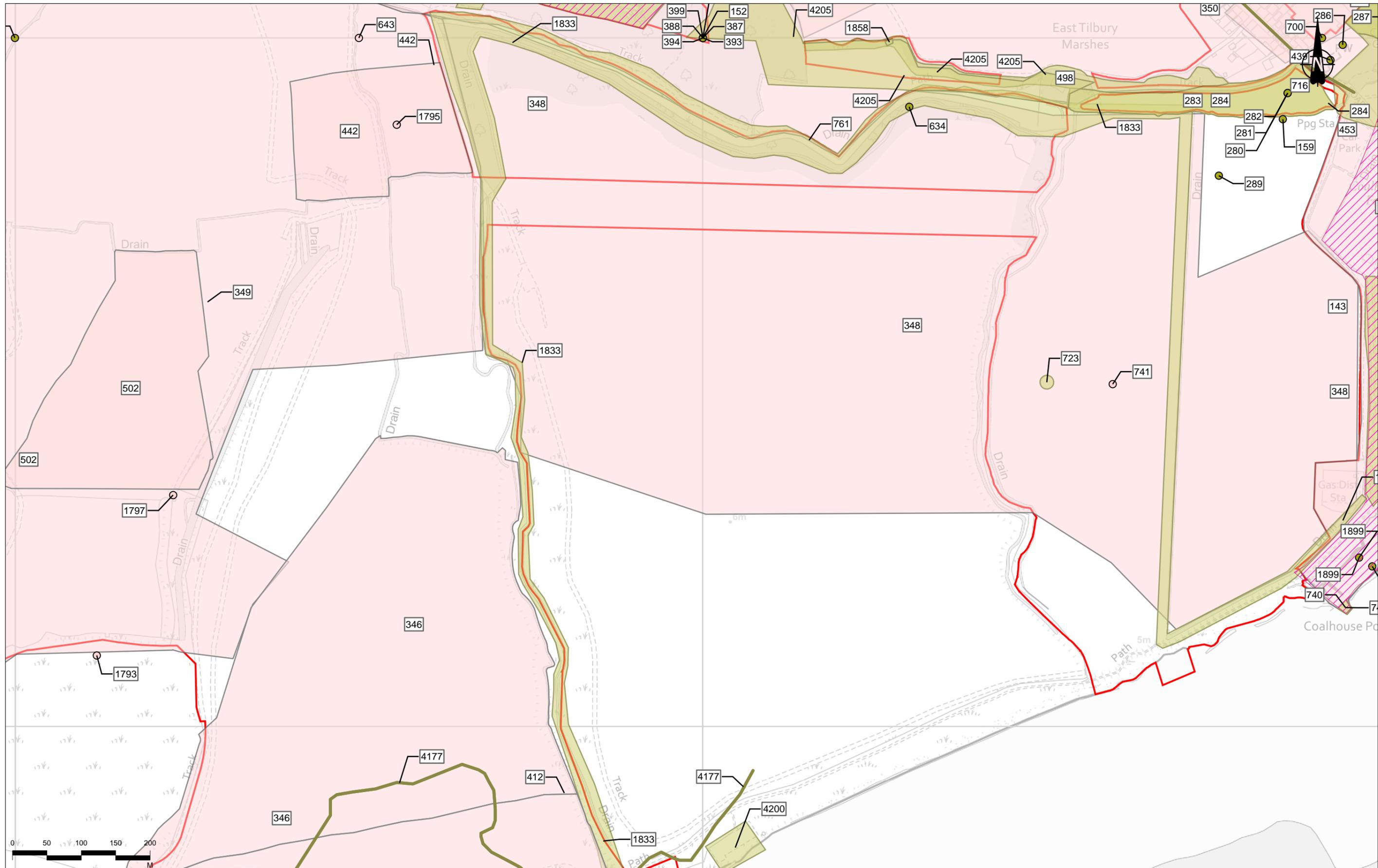
|                                  |                                |
|----------------------------------|--------------------------------|
| Order Limits                     | Assets Experiencing Effects    |
| 1km Cultural Heritage Study Area | Asset Not Experiencing Effects |
| Landscape Study Area             | Asset Not Experiencing Effects |
|                                  | Assets Experiencing Effects    |



Client: national highways

Project: LOWER THAMES CROSSING

|                             |  |               |         |          |     |
|-----------------------------|--|---------------|---------|----------|-----|
| Status                      | PINS SUBMISSION  | Original Size | A3      | Revision | P03 |
| Application Document Number | TR010032/APP/6.2   | Scale         | 1:5,000 |          |     |
| Drawing Title               | Figure 6.1 - Archaeological Baseline and Assets Assessed as Likely to Experience an Effect |               |         |          |     |
|                             | Page 49 of 103   |               |         |          |     |
| Drawing Number              | HE540039-CJV-EHR-SZP_EGNE0000000-DR-LE-50141   |               |         |          |     |



Contains Ordnance Survey data. © Crown copyright and database rights 2022. Ordnance Survey 100030649

| P02 | S8     | 26/10/2022 | DCO Application     | MPC   | JG   | BF     |
|-----|--------|------------|---------------------|-------|------|--------|
| P03 | S9     | 28/11/2023 | Deadline 9          | CD    | ED   | BF     |
| Rev | Status | Rev. Date  | Purpose of revision | Drawn | Chkd | Apprvd |

**Legend**

- Order Limits
- 1km Cultural Heritage Study Area
- Landscape Study Area

**Designated Archaeological Asset**

- Scheduled Monument (SM)

**Non-designated Archaeological Asset**

- Asset Not Experiencing Effects
- Asset Not Experiencing Effects
- Assets Experiencing Effects

**Assets Experiencing Effects**

- Assets Experiencing Effects



Client: **national highways**

Project: **LOWER THAMES CROSSING**

|                             |  |               |         |          |     |
|-----------------------------|--|---------------|---------|----------|-----|
| Status                      | PINS SUBMISSION  | Original Size | A3      | Revision | P03 |
| Application Document Number | TR010032/APP/6.2   | Scale         | 1:5,000 |          |     |
| Drawing Title               | Figure 6.1 - Archaeological Baseline and Assets Assessed as Likely to Experience an Effect |               |         |          |     |
|                             | Page 50 of 103   |               |         |          |     |
| Drawing Number              | HE540039-CJV-EHR-SZP_EGNE0000000-DR-LE-50141   |               |         |          |     |



Contains Ordnance Survey data. © Crown copyright and database rights 2022. Ordnance Survey 100030649

| P02 | S8     | 26/10/2022 | DCO Application     | MPC   | JG   | BF      |
|-----|--------|------------|---------------------|-------|------|---------|
| P03 | S9     | 28/11/2023 | Deadline 9          | CD    | ED   | BF      |
| Rev | Status | Rev. Date  | Purpose of revision | Drawn | Chkd | Apprv'd |

**Legend**

|                                  |                                     |                                |
|----------------------------------|-------------------------------------|--------------------------------|
| Order Limits                     | Designated Archaeological Asset     | Asset Not Experiencing Effects |
| 1km Cultural Heritage Study Area | Scheduled Monument (SM)             | Asset Not Experiencing Effects |
| Landscape Study Area             | Non-designated Archaeological Asset | Assets Experiencing Effects    |
|                                  | Asset Not Experiencing Effects      |                                |

|         |                       |
|---------|-----------------------|
| Client  |                       |
| Project | LOWER THAMES CROSSING |



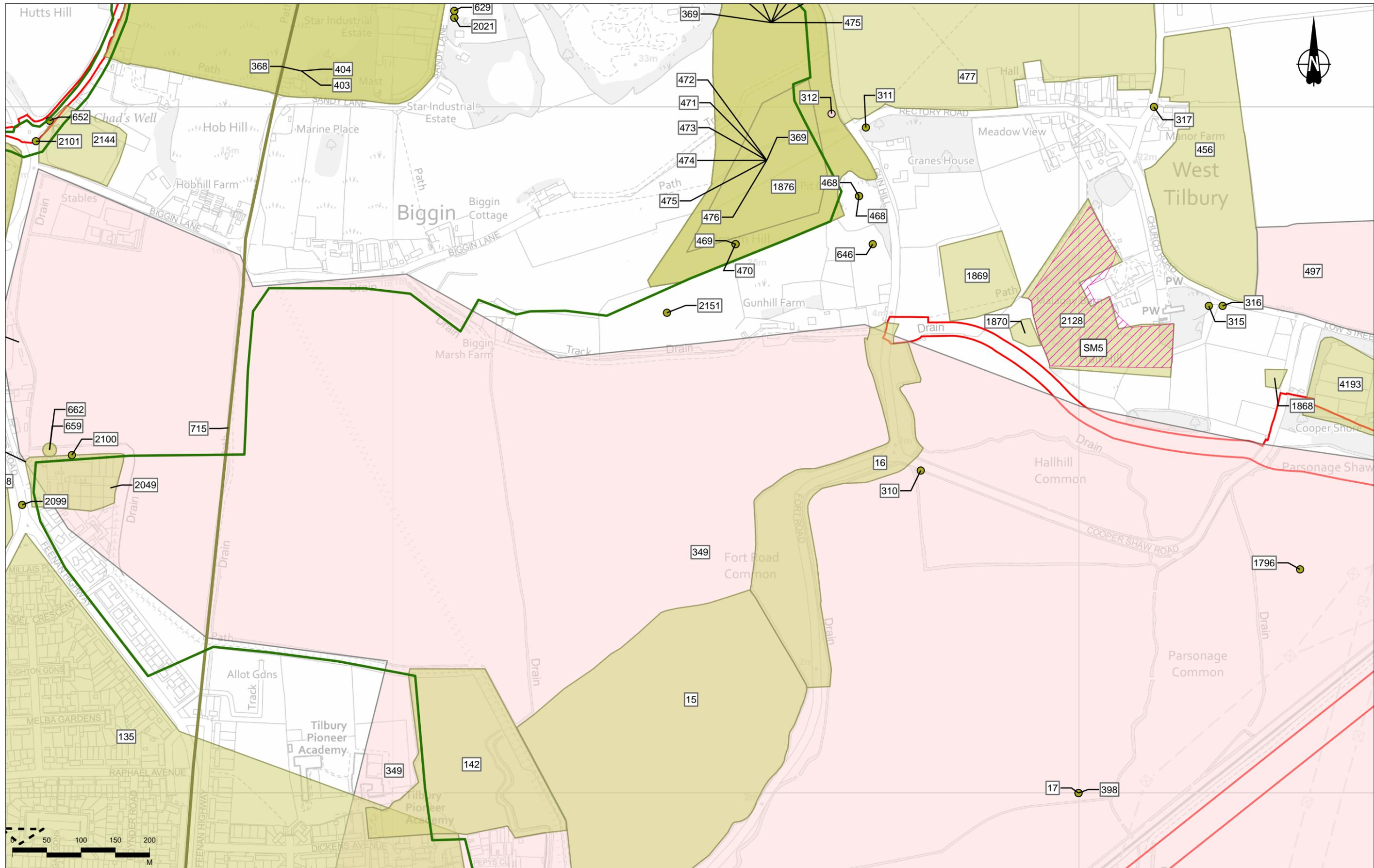
|                             |  |               |         |          |     |
|-----------------------------|--|---------------|---------|----------|-----|
| Status                      | PINS SUBMISSION  | Original Size | A3      | Revision | P03 |
| Application Document Number | TR010032/APP/6.2   | Scale         | 1:5,000 |          |     |
| Drawing Title               | Figure 6.1 - Archaeological Baseline and Assets Assessed as Likely to Experience an Effect |               |         |          |     |
|                             | Page 51 of 103   |               |         |          |     |
| Drawing Number              | HE540039-CJV-EHR-SZP_EGNE00000000-DR-LE-50141  |               |         |          |     |

|                             |  |               |         |          |     |
|-----------------------------|--|---------------|---------|----------|-----|
| Status                      | PINS SUBMISSION  | Original Size | A3      | Revision | P03 |
| Application Document Number | TR010032/APP/6.2   | Scale         | 1:5,000 |          |     |
| Drawing Title               | Figure 6.1 - Archaeological Baseline and Assets Assessed as Likely to Experience an Effect |               |         |          |     |
|                             | Page 51 of 103   |               |         |          |     |
| Drawing Number              | HE540039-CJV-EHR-SZP_EGNE00000000-DR-LE-50141  |               |         |          |     |









Contains Ordnance Survey data. © Crown copyright and database rights 2022. Ordnance Survey 100030649

|     |        |            |                     |       |      |       |
|-----|--------|------------|---------------------|-------|------|-------|
| P02 | S8     | 26/10/2022 | DCO Application     | MPC   | JG   | BF    |
| P03 | S9     | 26/11/2023 | Deadline 9          | CD    | ED   | BF    |
| Rev | Status | Rev. Date  | Purpose of revision | Drawn | Chkd | Apprv |

**Legend**

- Order Limits
- 1km Cultural Heritage Study Area
- Landscape Study Area

**Designated Archaeological Asset**

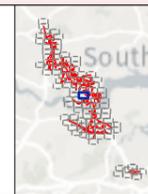
- Scheduled Monument (SM)

**Non-designated Archaeological Asset**

- Asset Not Experiencing Effects
- Assets Experiencing Effects

**Assets Experiencing Effects**

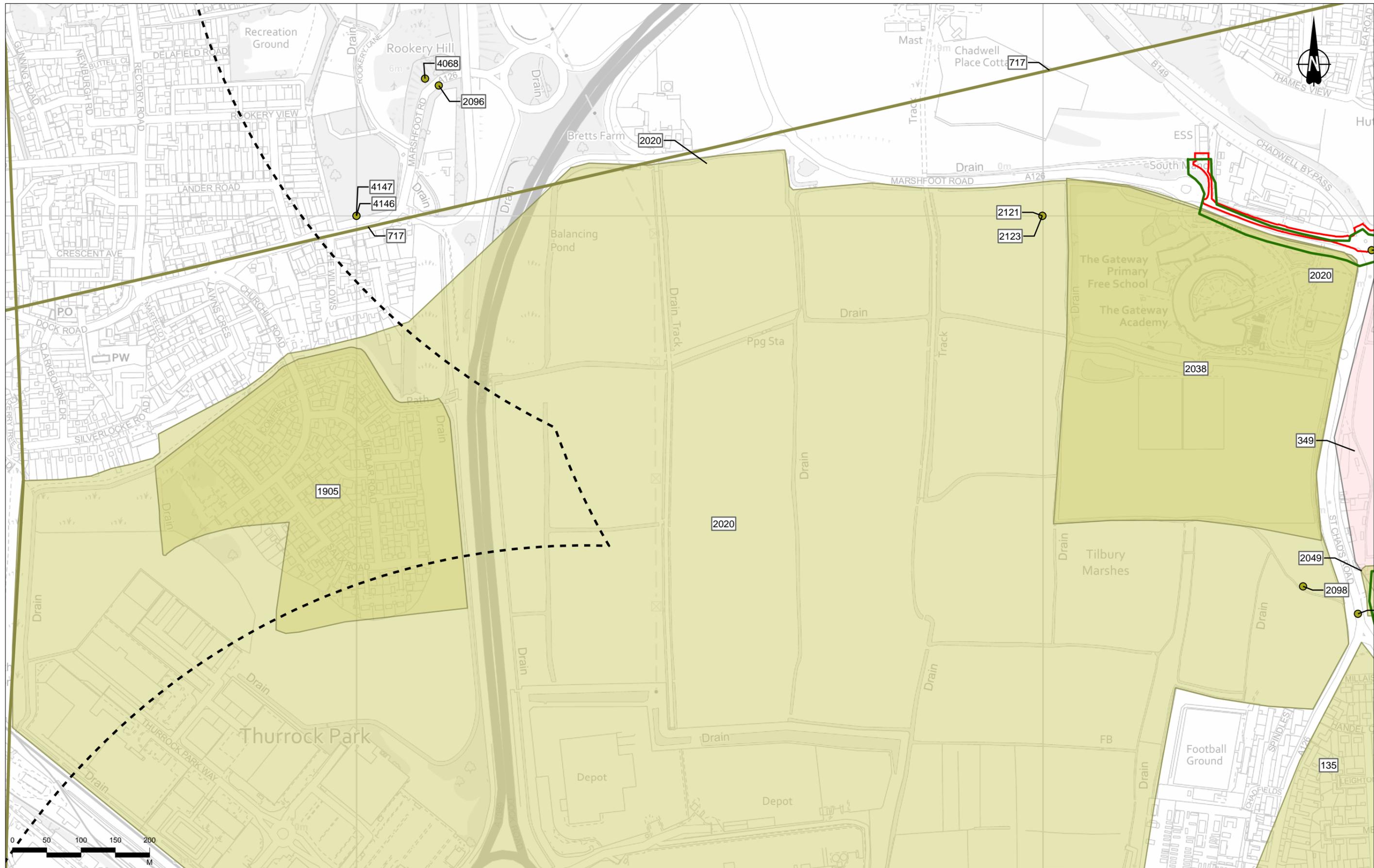
- Assets Experiencing Effects
- Asset Not Experiencing Effects
- Assets Experiencing Effects
- Asset Not Experiencing Effects



Client: **national highways**

Project: **LOWER THAMES CROSSING**

|                             |  |               |         |          |     |
|-----------------------------|--|---------------|---------|----------|-----|
| Status                      | PINS SUBMISSION  | Original Size | A3      | Revision | P03 |
| Application Document Number | TR010032/APP/6.2   | Scale         | 1:5,000 |          |     |
| Drawing Title               | Figure 6.1 - Archaeological Baseline and Assets Assessed as Likely to Experience an Effect<br>Page 54 of 103 |               |         |          |     |
| Drawing Number              | HE540039-CJV-EHR-SZP_EGNE0000000-DR-LE-50141   |               |         |          |     |



Contains Ordnance Survey data. © Crown copyright and database rights 2022. Ordnance Survey 100030649

| Rev | Status | Rev. Date  | Purpose of revision | Drawn | Chkd | Apprv'd |
|-----|--------|------------|---------------------|-------|------|---------|
| P02 | S8     | 26/10/2022 | DCO Application     | MPC   | JG   | BF      |
| P03 | S9     | 28/11/2023 | Deadline 9          | CD    | ED   | BF      |

**Legend**

- Order Limits
- 1km Cultural Heritage Study Area
- Landscape Study Area

**Non-designated Archaeological Asset**

- Asset Not Experiencing Effects
- Asset Experiencing Effects

- Asset Not Experiencing Effects
- Assets Experiencing Effects

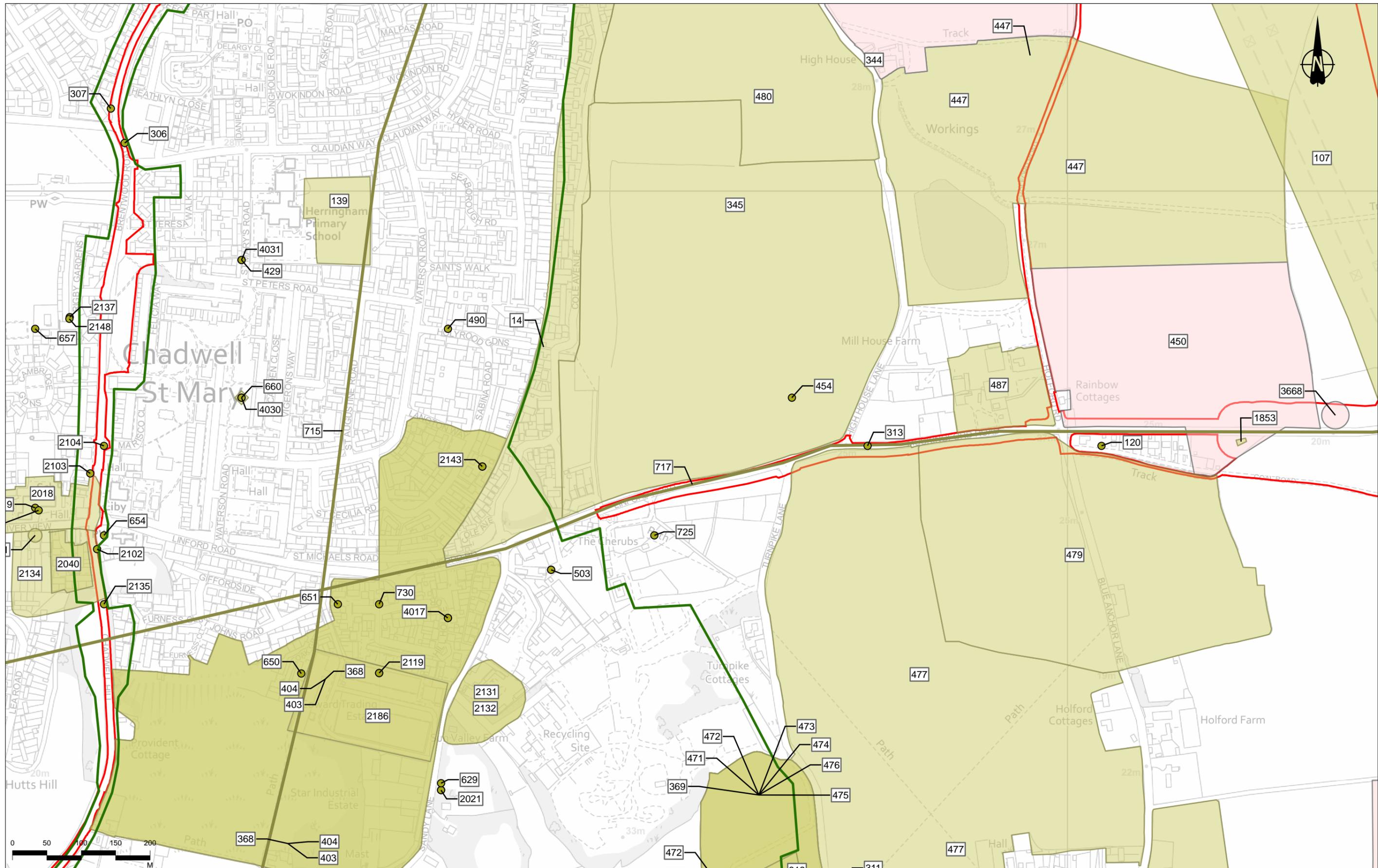
Client

Project

**LOWER THAMES CROSSING**

|                             |  |               |         |          |     |
|-----------------------------|--|---------------|---------|----------|-----|
| Status                      | PINS SUBMISSION  | Original Size | A3      | Revision | P03 |
| Application Document Number | TR010032/APP/6.2   | Scale         | 1:5,000 |          |     |
| Drawing Title               | Figure 6.1 - Archaeological Baseline and Assets Assessed as Likely to Experience an Effect |               |         |          |     |
|                             | Page 55 of 103   |               |         |          |     |
| Drawing Number              | HE540039-CJV-EHR-SZP_EGNE0000000-DR-LE-50141   |               |         |          |     |



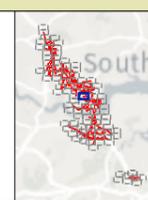


Contains Ordnance Survey data. © Crown copyright and database rights 2022. Ordnance Survey 100030649

|     |        |            |                     |       |      |        |
|-----|--------|------------|---------------------|-------|------|--------|
| P02 | S8     | 26/10/2022 | DCO Application     | MPC   | JG   | BF     |
| P03 | S9     | 28/11/2023 | Deadline 9          | CD    | ED   | BF     |
| Rev | Status | Rev. Date  | Purpose of revision | Drawn | Chkd | Appr'd |

|  |              |  |                                  |                                |                      |                             |
|--|--------------|--|----------------------------------|--------------------------------|----------------------|-----------------------------|
|  | Order Limits |  | 1km Cultural Heritage Study Area |                                | Landscape Study Area |                             |
| <b>Non-designated Archaeological Asset</b> |              |  |                                  | Asset Not Experiencing Effects |                      | Assets Experiencing Effects |

|  |                                |
|--|--------------------------------|
|  | Asset Not Experiencing Effects |
|  | Assets Experiencing Effects    |



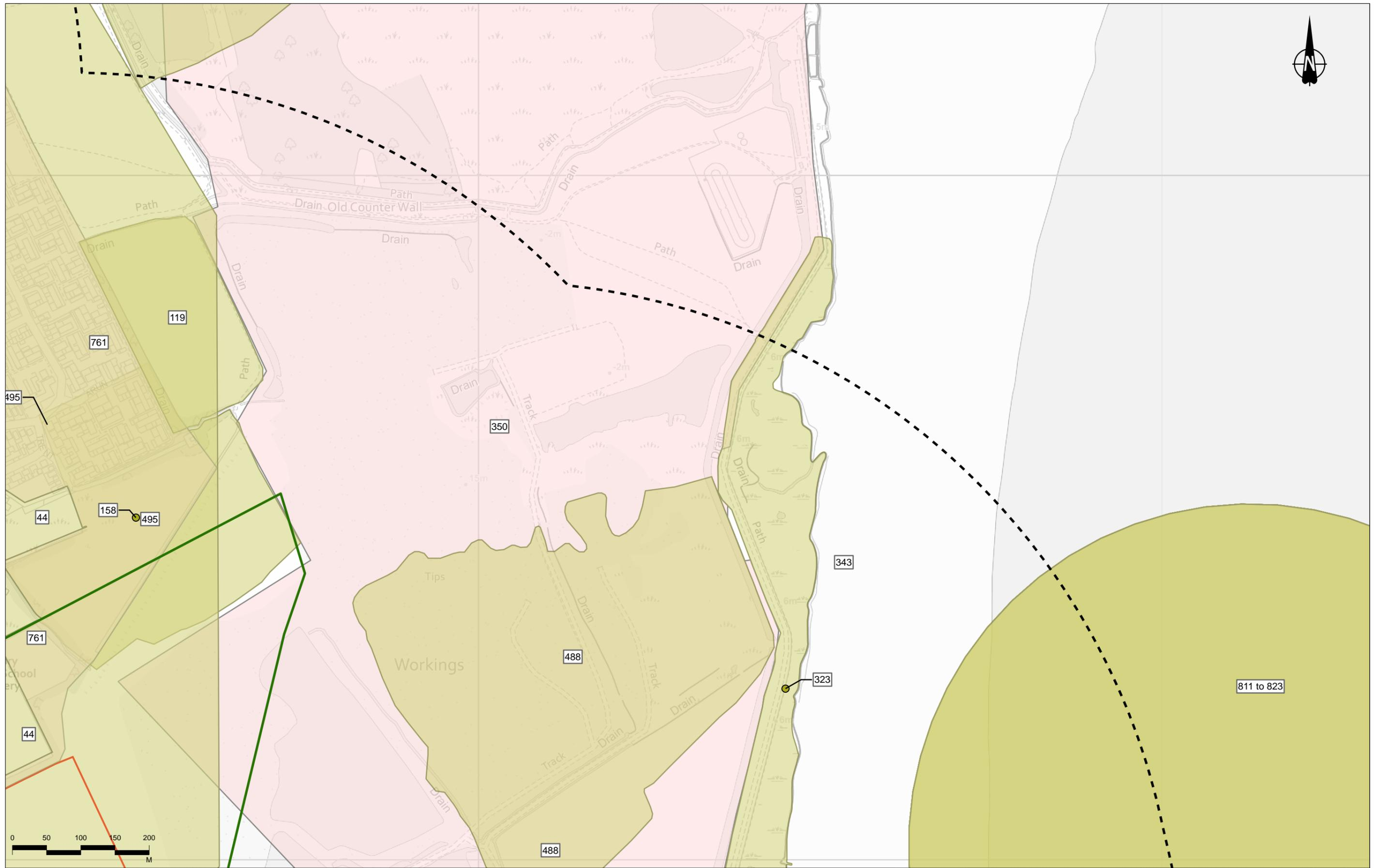
Client: national highways

Project: LOWER THAMES CROSSING

|                             |  |               |         |          |     |
|-----------------------------|--|---------------|---------|----------|-----|
| Status                      | PINS SUBMISSION  | Original Size | A3      | Revision | P03 |
| Application Document Number | TR010032/APP/6.2   | Scale         | 1:5,000 |          |     |
| Drawing Title               | Figure 6.1 - Archaeological Baseline and Assets Assessed as Likely to Experience an Effect |               |         |          |     |
| Drawing Number              | HE540039-CJV-EHR-SZP_EGNE0000000-DR-LE-50141   |               |         |          |     |

Page 57 of 103



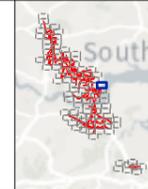


Contains Ordnance Survey data. © Crown copyright and database rights 2022. Ordnance Survey 100030649

| P02 | S8     | 26/10/2022 | DCO Application     | MPC   | JG   | BF      |
|-----|--------|------------|---------------------|-------|------|---------|
| P03 | S9     | 28/11/2023 | Deadline 9          | CD    | ED   | BF      |
| Rev | Status | Rev. Date  | Purpose of revision | Drawn | Chkd | Apprv'd |

- Legend**
- Order Limits
  - 1km Cultural Heritage Study Area
  - Landscape Study Area
- Non-designated Archaeological Asset**
- Asset Not Experiencing Effects

- Asset Not Experiencing Effects
- Assets Experiencing Effects



Client

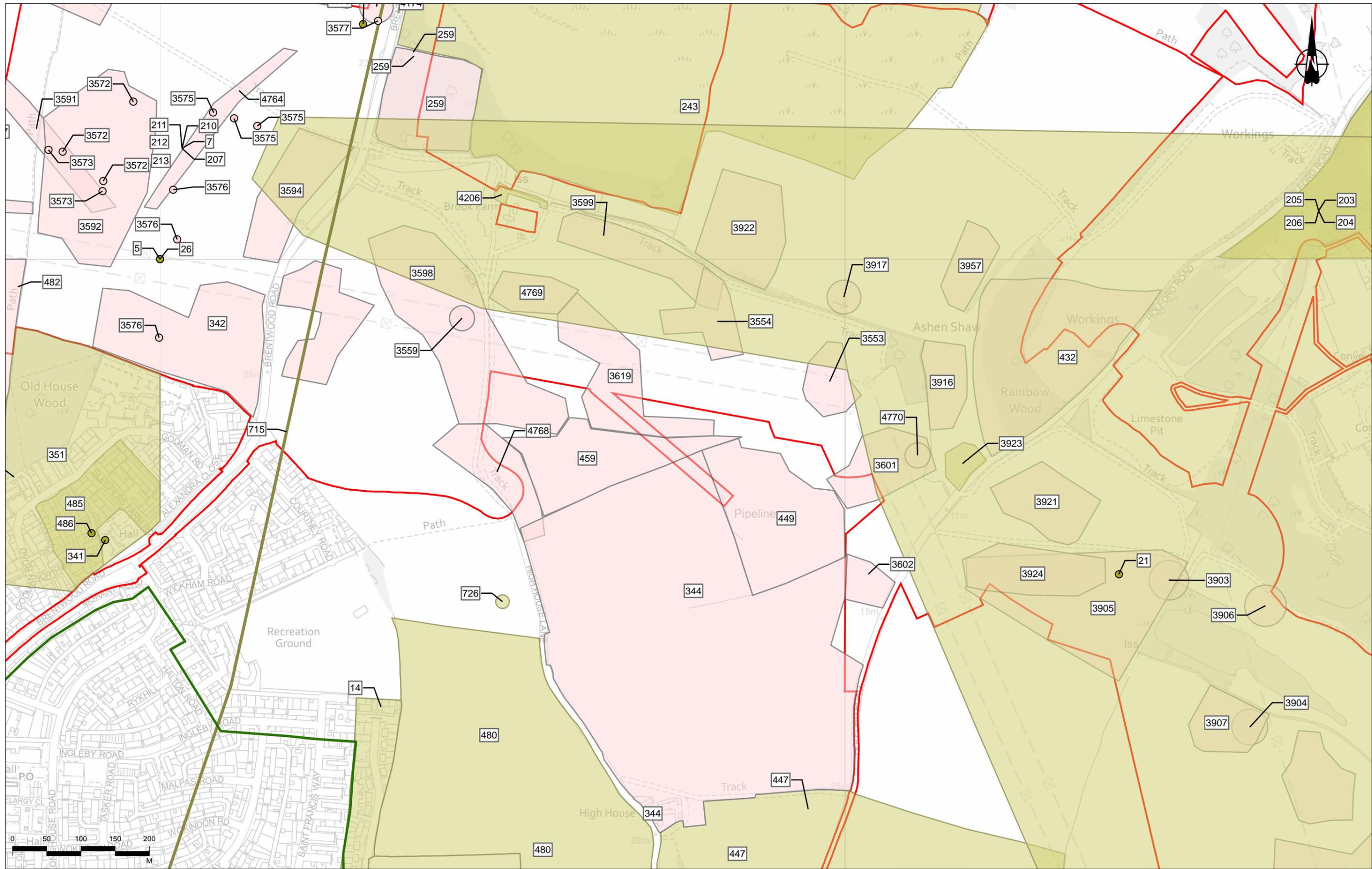


Project

**LOWER THAMES CROSSING**

|                             |  |               |         |          |     |
|-----------------------------|--|---------------|---------|----------|-----|
| Status                      | PINS SUBMISSION  | Original Size | A3      | Revision | P03 |
| Application Document Number | TR010032/APP/6.2   | Scale         | 1:5,000 |          |     |
| Drawing Title               | Figure 6.1 - Archaeological Baseline and Assets Assessed as Likely to Experience an Effect |               |         |          |     |
|                             | Page 59 of 103   |               |         |          |     |
| Drawing Number              | HE540039-CJV-EHR-SZP_EGNE0000000-DR-LE-50141   |               |         |          |     |





Contains Ordnance Survey data. © Crown copyright and database rights 2022. Ordnance Survey 100030649

|     |        |            |                     |       |      |        |
|-----|--------|------------|---------------------|-------|------|--------|
| P02 | S8     | 26/10/2022 | DCO Application     | MPC   | JG   | BF     |
| P03 | S9     | 28/11/2023 | Deadline 9          | CD    | ED   | BF     |
| Rev | Status | Rev. Date  | Purpose of revision | Drawn | Chkd | Appr'd |

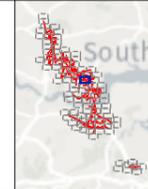
**Legend**

- Order Limits
- 1km Cultural Heritage Study Area
- Landscape Study Area

**Non-designated Archaeological Asset**

- Asset Not Experiencing Effects
- Assets Experiencing Effects

- Asset Not Experiencing Effects
- Assets Experiencing Effects

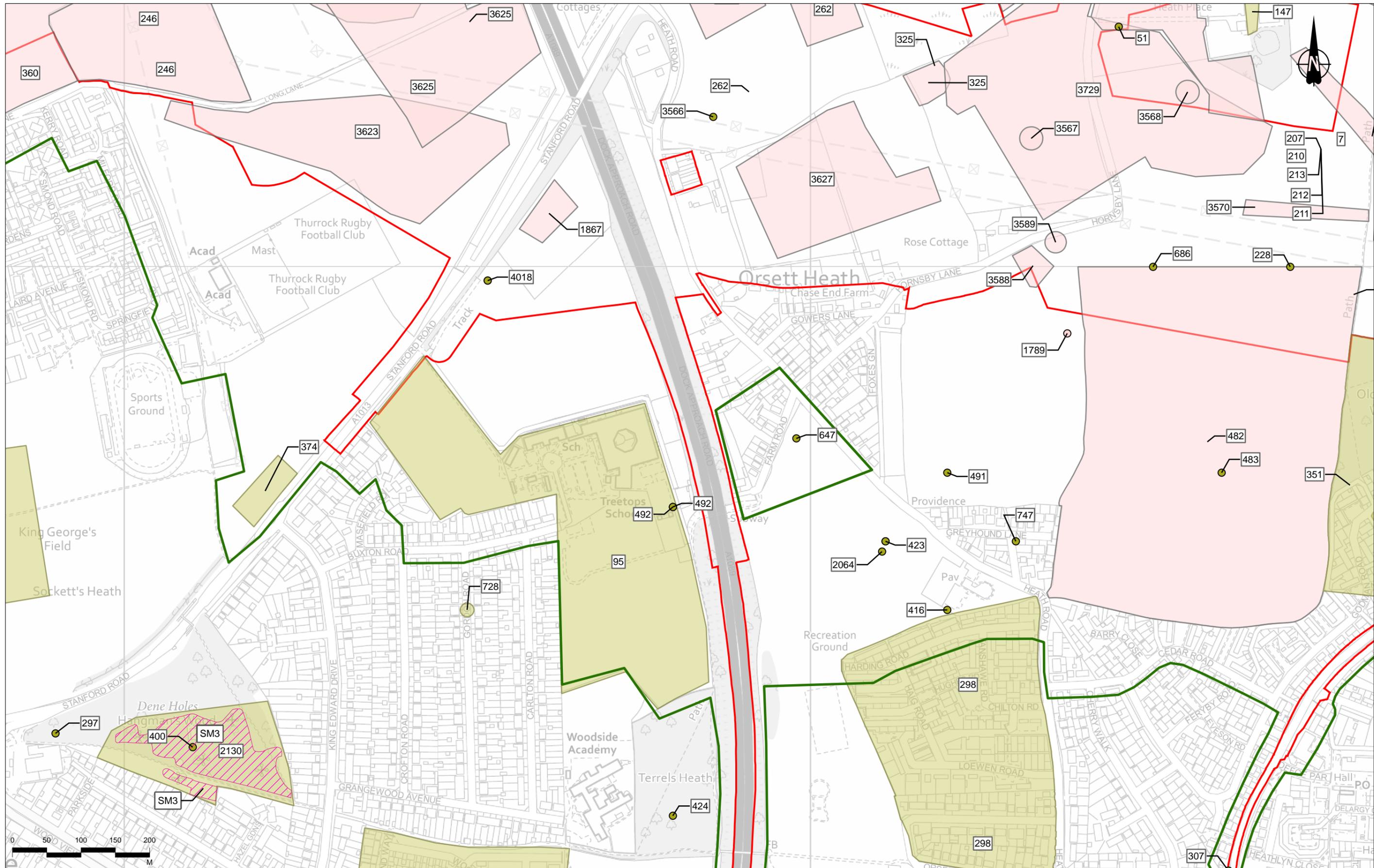


Client: **national highways**

Project: **LOWER THAMES CROSSING**

|                             |  |               |         |          |     |
|-----------------------------|--|---------------|---------|----------|-----|
| Status                      | PINS SUBMISSION  | Original Size | A3      | Revision | P03 |
| Application Document Number | TR010032/APP/6.2   | Scale         | 1:5,000 |          |     |
| Drawing Title               | Figure 6.1 - Archaeological Baseline and Assets Assessed as Likely to Experience an Effect |               |         |          |     |
|                             | Page 61 of 103   |               |         |          |     |
| Drawing Number              | HE540039-CJV-EHR-SZP_EGNE0000000-DR-LE-50141   |               |         |          |     |





Contains Ordnance Survey data. © Crown copyright and database rights 2022. Ordnance Survey 100030649

|     |        |            |                     |       |      |         |
|-----|--------|------------|---------------------|-------|------|---------|
| P02 | S8     | 26/10/2022 | DCO Application     | MPC   | JG   | BF      |
| P03 | S9     | 28/11/2023 | Deadline 9          | CD    | ED   | BF      |
| Rev | Status | Rev. Date  | Purpose of revision | Drawn | Chkd | Apprv'd |

**Legend**

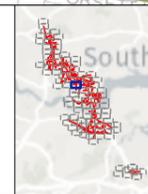
- Order Limits
- 1km Cultural Heritage Study Area
- Landscape Study Area

**Designated Archaeological Asset**

- Scheduled Monument (SM)

**Non-designated Archaeological Asset**

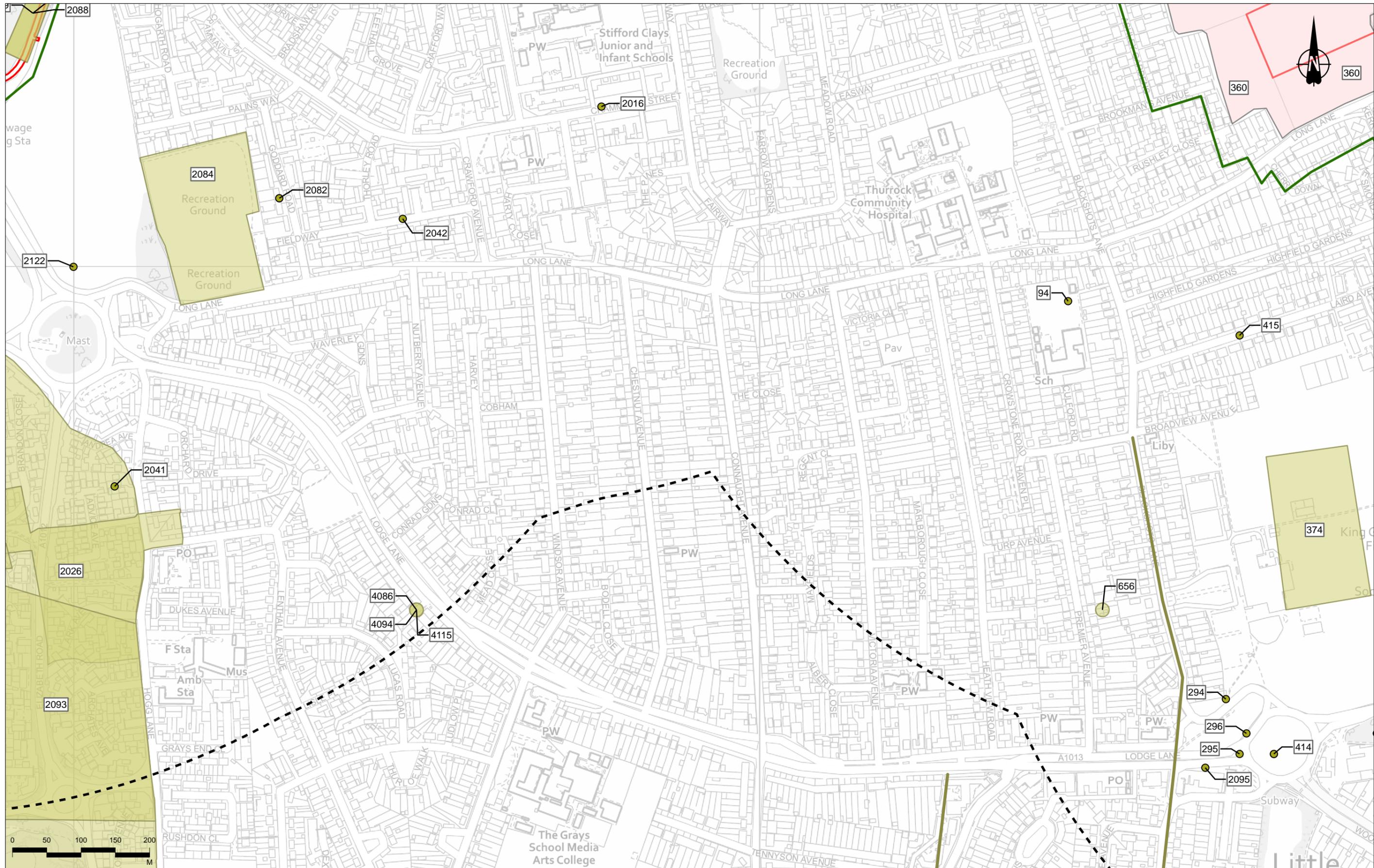
- Asset Not Experiencing Effects
- Assets Experiencing Effects
- Assets Experiencing Effects
- Asset Not Experiencing Effects



Client: **national highways**

Project: **LOWER THAMES CROSSING**

|                             |  |               |         |          |     |
|-----------------------------|--|---------------|---------|----------|-----|
| Status                      | PINS SUBMISSION  | Original Size | A3      | Revision | P03 |
| Application Document Number | TR010032/APP/6.2   | Scale         | 1:5,000 |          |     |
| Drawing Title               | Figure 6.1 - Archaeological Baseline and Assets Assessed as Likely to Experience an Effect |               |         |          |     |
|                             | Page 62 of 103   |               |         |          |     |
| Drawing Number              | HE540039-CJV-EHR-SZP_EGNE0000000-DR-LE-50141   |               |         |          |     |

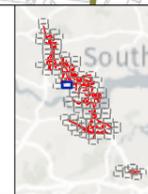


Contains Ordnance Survey data. © Crown copyright and database rights 2022. Ordnance Survey 100030649

|     |        |            |                     |       |      |        |
|-----|--------|------------|---------------------|-------|------|--------|
| P02 | S8     | 26/10/2022 | DCO Application     | MPC   | JG   | BF     |
| P03 | S9     | 28/11/2023 | Deadline 9          | CD    | ED   | BF     |
| Rev | Status | Rev. Date  | Purpose of revision | Drawn | Chkd | Apprvd |

|  |                                  |                      |
|--|----------------------------------|----------------------|
| Order Limits                               | 1km Cultural Heritage Study Area | Landscape Study Area |
| <b>Non-designated Archaeological Asset</b> |                                  |                      |
| Asset Not Experiencing Effects             | Assets Experiencing Effects      |                      |
| Asset Not Experiencing Effects             |                                  |                      |

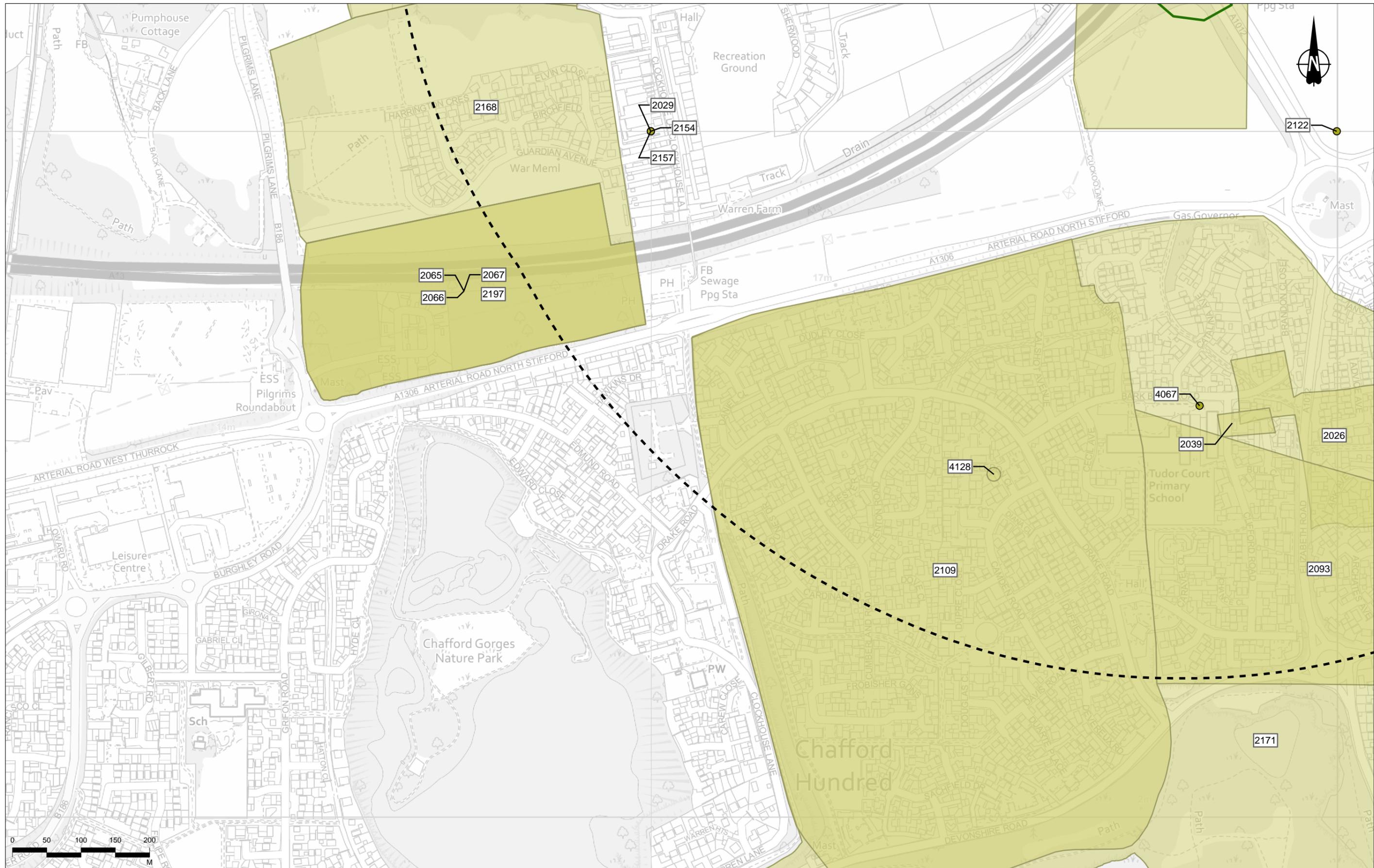
|                                |                             |
|--------------------------------|-----------------------------|
| Asset Not Experiencing Effects | Assets Experiencing Effects |
|--------------------------------|-----------------------------|



Client: national highways

Project: LOWER THAMES CROSSING

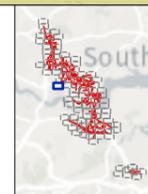
|                             |  |               |         |          |     |
|-----------------------------|--|---------------|---------|----------|-----|
| Status                      | PINS SUBMISSION  | Original Size | A3      | Revision | P03 |
| Application Document Number | TR010032/APP/6.2   | Scale         | 1:5,000 |          |     |
| Drawing Title               | Figure 6.1 - Archaeological Baseline and Assets Assessed as Likely to Experience an Effect |               |         |          |     |
| Drawing Number              | HE540039-CJV-EHR-SZP_EGNE0000000-DR-LE-50141   |               |         |          |     |
| Page 63 of 103              |  |               |         |          |     |



Contains Ordnance Survey data. © Crown copyright and database rights 2022. Ordnance Survey 100030649

|     |        |            |                     |       |      |         |
|-----|--------|------------|---------------------|-------|------|---------|
| P02 | S8     | 26/10/2022 | DCO Application     | MPC   | JG   | BF      |
| P03 | S9     | 28/11/2023 | Deadline 9          | CD    | ED   | BF      |
| Rev | Status | Rev. Date  | Purpose of revision | Drawn | Chkd | Apprv'd |

|                                  |  |
|----------------------------------|--|
| 1km Cultural Heritage Study Area | <b>Non-designated Archaeological Asset</b> |
| Landscape Study Area             | Asset Not Experiencing Effects             |
|                                  | Asset Not Experiencing Effects             |

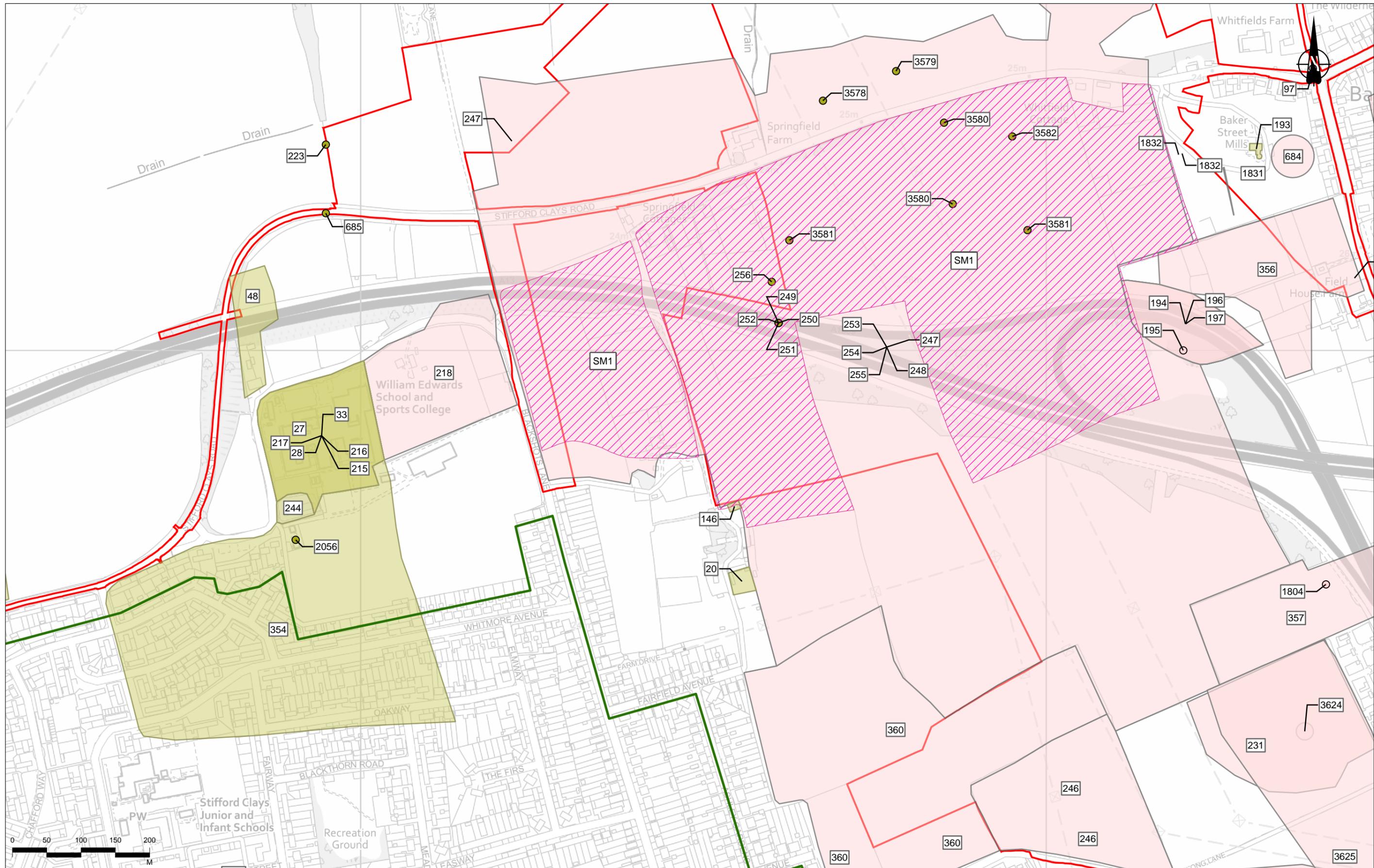


Client  
 national highways

Project  
**LOWER THAMES CROSSING**

|                             |  |               |         |          |     |
|-----------------------------|--|---------------|---------|----------|-----|
| Status                      | PINS SUBMISSION  | Original Size | A3      | Revision | P03 |
| Application Document Number | TR010032/APP/6.2   | Scale         | 1:5,000 |          |     |
| Drawing Title               | Figure 6.1 - Archaeological Baseline and Assets Assessed as Likely to Experience an Effect |               |         |          |     |
|                             | Page 64 of 103   |               |         |          |     |
| Drawing Number              | HE540039-CJV-EHR-SZP_EGNE0000000-DR-LE-50141   |               |         |          |     |

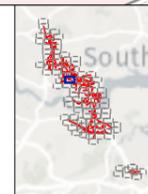




Contains Ordnance Survey data. © Crown copyright and database rights 2022. Ordnance Survey 100030649

|     |        |            |                     |       |      |       |
|-----|--------|------------|---------------------|-------|------|-------|
| P02 | S8     | 26/10/2022 | DCO Application     | MPC   | JG   | BF    |
| P03 | S9     | 28/11/2023 | Deadline 9          | CD    | ED   | BF    |
| Rev | Status | Rev. Date  | Purpose of revision | Drawn | Chkd | Apprv |

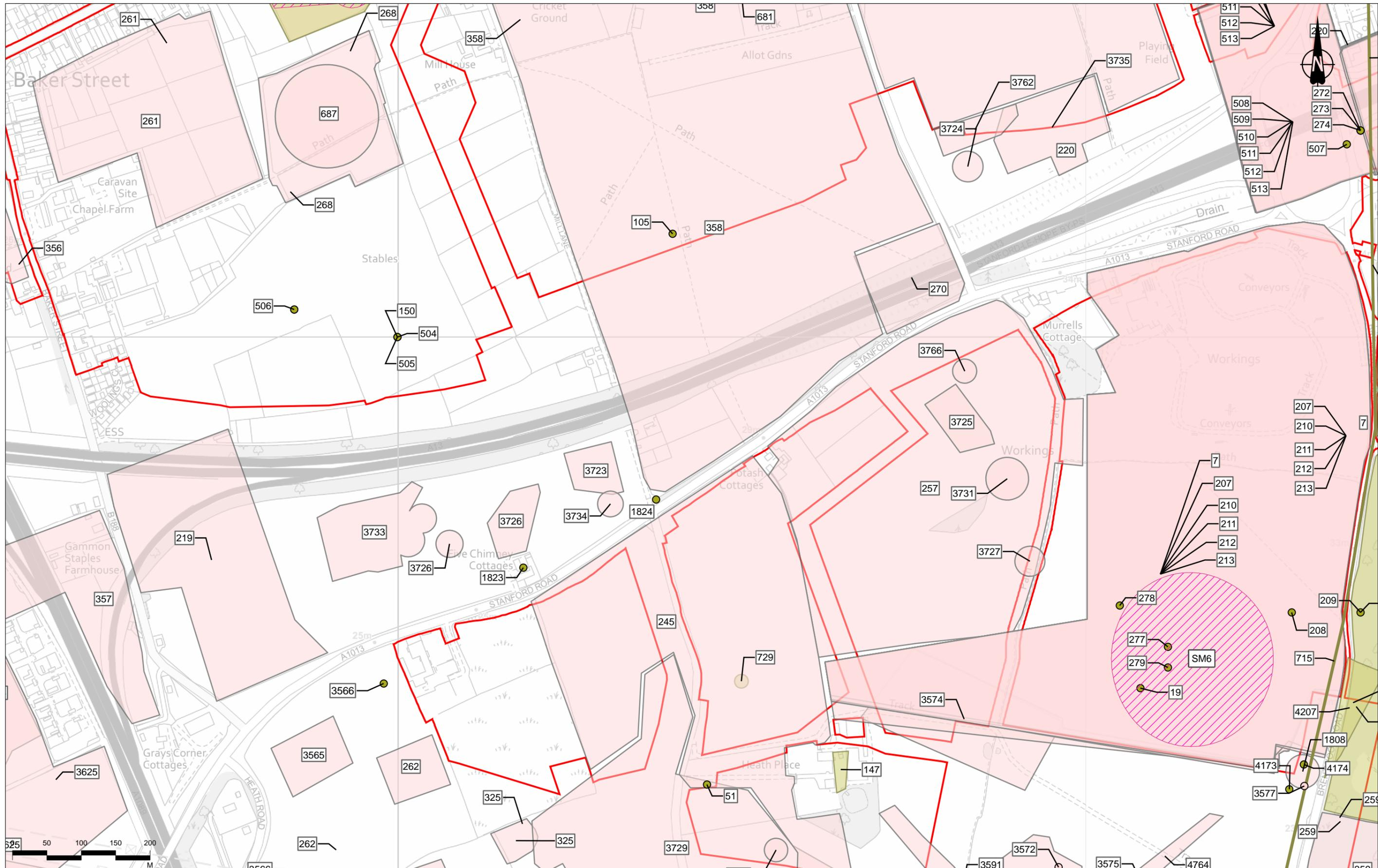
|                                  |  |                                |
|----------------------------------|--|--------------------------------|
| Order Limits                     | <b>Designated Archaeological Asset</b>     | Assets Experiencing Effects    |
| 1km Cultural Heritage Study Area | Scheduled Monument (SM)                    | Asset Not Experiencing Effects |
| Landscape Study Area             | <b>Non-designated Archaeological Asset</b> | Assets Experiencing Effects    |
|                                  | Asset Not Experiencing Effects             |                                |



Client: **national highways**

Project: **LOWER THAMES CROSSING**

|                             |  |               |         |          |     |
|-----------------------------|--|---------------|---------|----------|-----|
| Status                      | PINS SUBMISSION  | Original Size | A3      | Revision | P03 |
| Application Document Number | TR010032/APP/6.2   | Scale         | 1:5,000 |          |     |
| Drawing Title               | Figure 6.1 - Archaeological Baseline and Assets Assessed as Likely to Experience an Effect |               |         |          |     |
|                             | Page 66 of 103   |               |         |          |     |
| Drawing Number              | HE540039-CJV-EHR-SZP_EGNE0000000-DR-LE-50141   |               |         |          |     |



Contains Ordnance Survey data. © Crown copyright and database rights 2022. Ordnance Survey 100030649

|     |        |            |                     |       |      |        |
|-----|--------|------------|---------------------|-------|------|--------|
| P02 | S8     | 26/10/2022 | DCO Application     | MPC   | JG   | BF     |
| P03 | S9     | 28/11/2023 | Deadline 9          | CD    | ED   | BF     |
| Rev | Status | Rev. Date  | Purpose of revision | Drawn | Chkd | Apprvd |

**Legend**

- Order Limits
- 1km Cultural Heritage Study Area
- Landscape Study Area

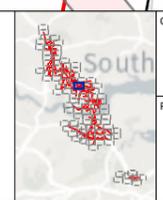
**Designated Archaeological Asset**

- Scheduled Monument (SM)

**Non-designated Archaeological Asset**

- Asset Not Experiencing Effects
- Assets Experiencing Effects

- Assets Experiencing Effects
- Asset Not Experiencing Effects
- Asset Not Experiencing Effects
- Assets Experiencing Effects
- Asset Not Experiencing Effects

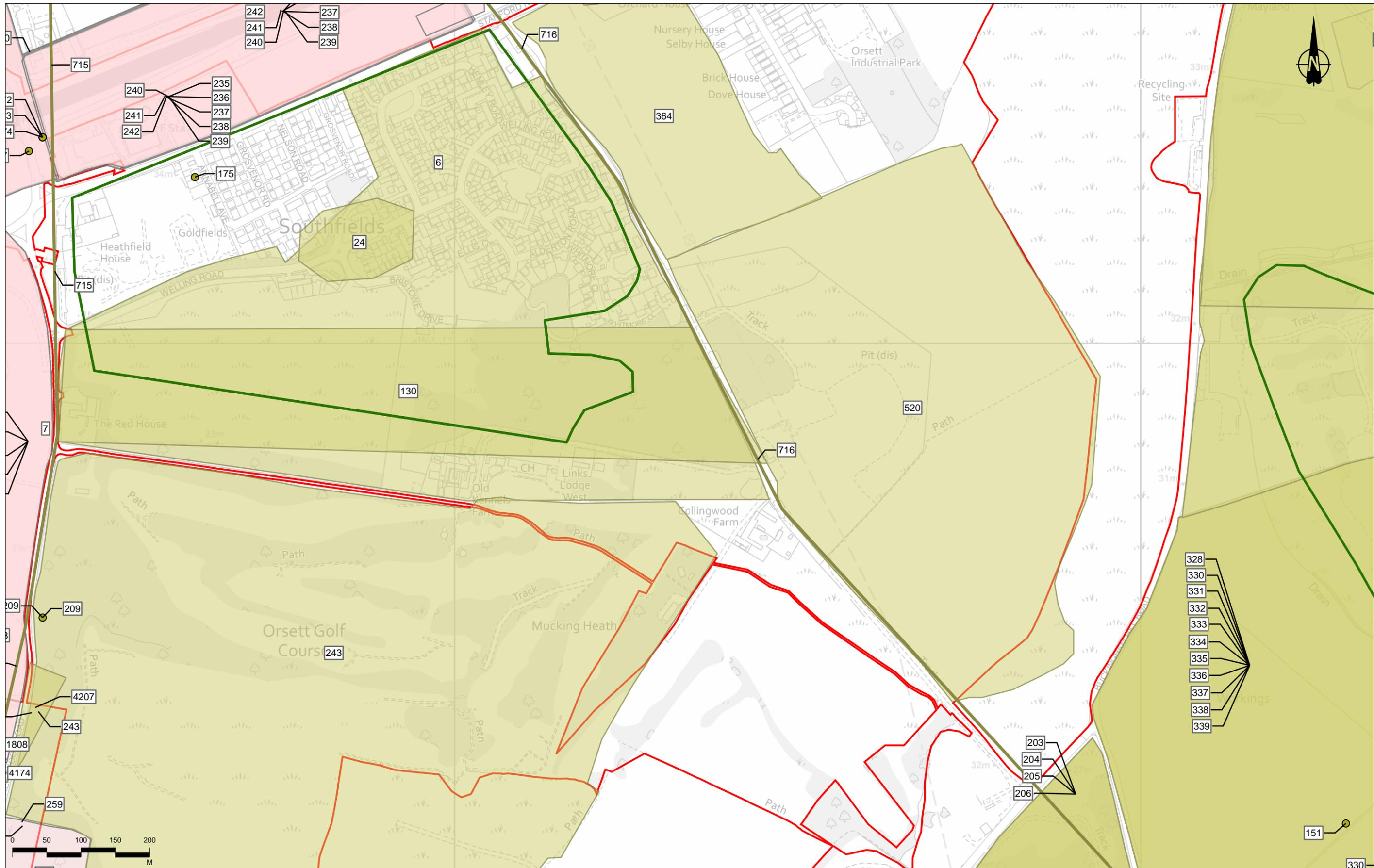


Client: **national highways**

Project: **LOWER THAMES CROSSING**

|                             |  |               |         |          |     |
|-----------------------------|--|---------------|---------|----------|-----|
| Status                      | PINS SUBMISSION  | Original Size | A3      | Revision | P03 |
| Application Document Number | TR010032/APP/6.2   | Scale         | 1:5,000 |          |     |
| Drawing Title               | Figure 6.1 - Archaeological Baseline and Assets Assessed as Likely to Experience an Effect |               |         |          |     |
| Drawing Number              | HE540039-CJV-EHR-SZP_EGNE0000000-DR-LE-50141   |               |         |          |     |

Page 67 of 103



Contains Ordnance Survey data. © Crown copyright and database rights 2022. Ordnance Survey 100030649

| P02 | S8     | 26/10/2022 | DCO Application     | MPC   | JG   | BF     |
|-----|--------|------------|---------------------|-------|------|--------|
| P03 | S9     | 28/11/2023 | Deadline 9          | CD    | ED   | BF     |
| Rev | Status | Rev. Date  | Purpose of revision | Drawn | Chkd | Appr'd |

**Legend**

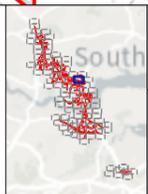
- Order Limits
- 1km Cultural Heritage Study Area
- Landscape Study Area

**Non-designated Archaeological Asset**

- Asset Not Experiencing Effects
- Asset Experiencing Effects

**Asset Status**

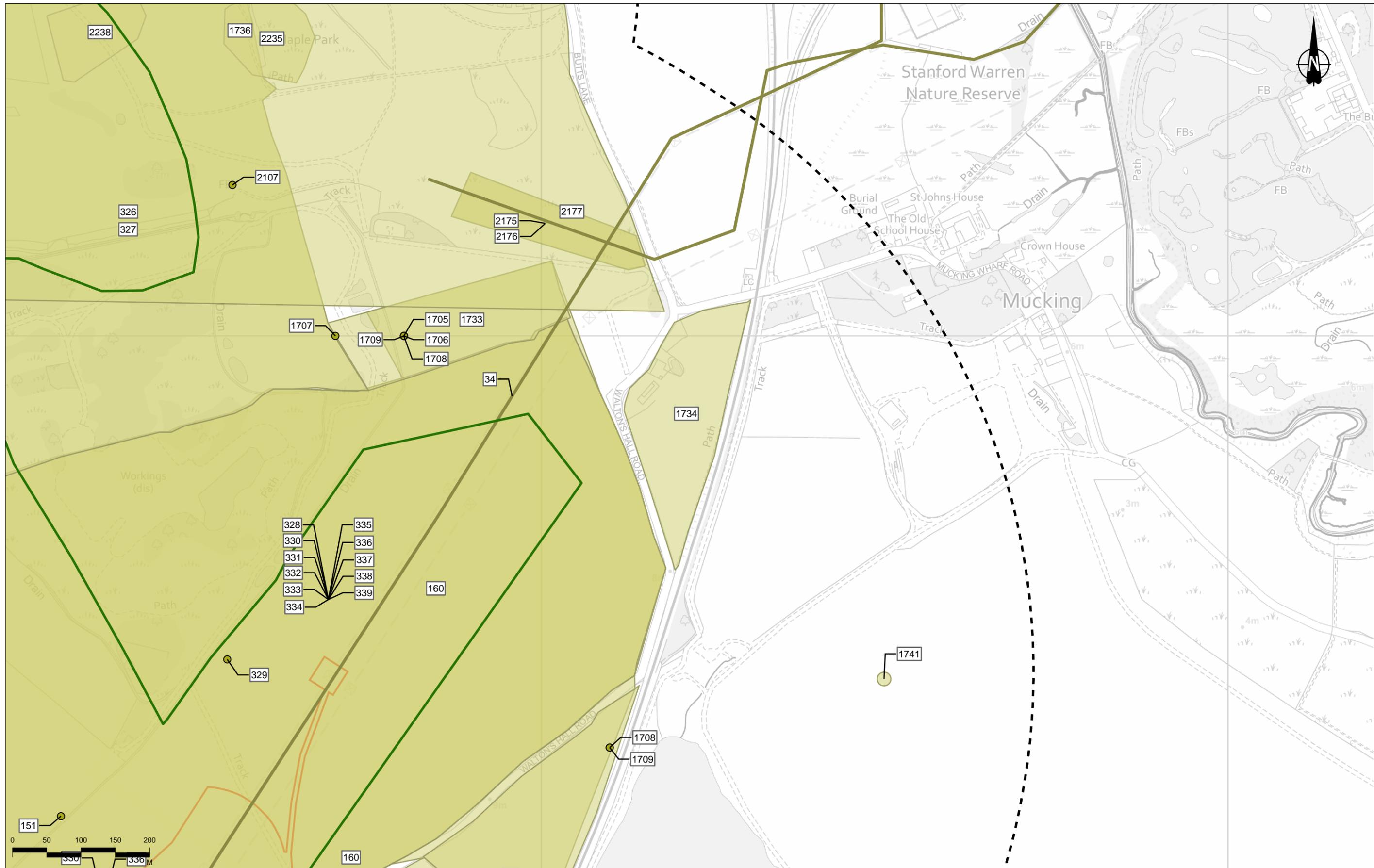
- Asset Not Experiencing Effects
- Assets Experiencing Effects



Client: **national highways**

Project: **LOWER THAMES CROSSING**

|                             |  |               |         |          |     |
|-----------------------------|--|---------------|---------|----------|-----|
| Status                      | PINS SUBMISSION  | Original Size | A3      | Revision | P03 |
| Application Document Number | TR010032/APP/6.2   | Scale         | 1:5,000 |          |     |
| Drawing Title               | Figure 6.1 - Archaeological Baseline and Assets Assessed as Likely to Experience an Effect |               |         |          |     |
|                             | Page 68 of 103   |               |         |          |     |
| Drawing Number              | HE540039-CJV-EHR-SZP_EGNE0000000-DR-LE-50141   |               |         |          |     |



Contains Ordnance Survey data. © Crown copyright and database rights 2022. Ordnance Survey 100030649

|     |        |            |                     |       |      |        |
|-----|--------|------------|---------------------|-------|------|--------|
| P02 | S8     | 26/10/2022 | DCO Application     | MPC   | JG   | BF     |
| P03 | S9     | 28/11/2023 | Deadline 9          | CD    | ED   | BF     |
| Rev | Status | Rev. Date  | Purpose of revision | Drawn | Chkd | Appr'd |

**Legend**

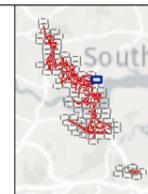
- Order Limits
- 1km Cultural Heritage Study Area
- Landscape Study Area

**Non-designated Archaeological Asset**

- Asset Not Experiencing Effects

**Asset Not Experiencing Effects**

- Asset Not Experiencing Effects



Client  
**national highways**

Project  
**LOWER THAMES CROSSING**

|                             |  |               |         |          |     |
|-----------------------------|--|---------------|---------|----------|-----|
| Status                      | PINS SUBMISSION  | Original Size | A3      | Revision | P03 |
| Application Document Number | TR010032/APP/6.2   | Scale         | 1:5,000 |          |     |
| Drawing Title               | Figure 6.1 - Archaeological Baseline and Assets Assessed as Likely to Experience an Effect |               |         |          |     |
|                             | Page 69 of 103   |               |         |          |     |
| Drawing Number              | HE540039-CJV-EHR-SZP_EGNE0000000-DR-LE-50141   |               |         |          |     |



If you need help accessing this or any other National Highways information, please call **0300 123 5000** and we will help you.

© Crown copyright 2023.

You may re-use this information (not including logos) free of charge in any format or medium, under the terms of the Open Government Licence. To view this licence:

visit [www.nationalarchives.gov.uk/doc/open-government-licence/](http://www.nationalarchives.gov.uk/doc/open-government-licence/)

write to the **Information Policy Team, The National Archives, Kew, London TW9 4DU**, or email [psi@nationalarchives.gsi.gov.uk](mailto:psi@nationalarchives.gsi.gov.uk).

Mapping (where present): © Crown copyright and database rights 2023 OS 100030649. You are permitted to use this data solely to enable you to respond to, or interact with, the organisation that provided you with the data. You are not permitted to copy, sub-license, distribute or sell any of this data to third parties in any form.

If you have any enquiries about this publication email [info@nationalhighways.co.uk](mailto:info@nationalhighways.co.uk) or call **0300 123 5000\***.

\*Calls to 03 numbers cost no more than a national rate call to an 01 or 02 number and must count towards any inclusive minutes in the same way as 01 and 02 calls. These rules apply to calls from any type of line including mobile, BT, other fixed line or payphone. Calls may be recorded or monitored.

Printed on paper from well-managed forests and other controlled sources when issued directly by National Highways.

Registered office Bridge House, 1 Walnut Tree Close, Guildford GU1 4LZ

National Highways Limited registered in England and Wales number 09346363